Cabarrus Rowan Urban Area Metropolitan Planning Organization Transportation Advisory Committee

Wednesday March 27, 2024
5:30 pm
Dinner provided by
Town of Cleveland

PUBLIC WIFI PASSWORD I-Love-Kannapolis!

NC Research Campus Kannapolis City Hall 401 Laureate Way Kannapolis, NC 28081

Agenda

1) Call to Order

TAC Chair Barnhardt

- Pledge of Allegiance
- Roll Call of Members for Quorum & Introduction of Guests
- List of Eligible TAC Voting Members
- Ethics Reminder
- Chamber of Commerce Update
- Speakers from the Floor (3 minutes per speaker)
- Adjustments/Approval to the Agenda including Consent

CONSENT AGENDA

All items on the consent agenda are considered to be routine and may be enacted by one motion. If a TAC member requests discussion on an item, the item will be removed from the consent agenda and considered separately. The following items are presented for TAC consideration on the Consent Agenda:

2) CTP Amendments

Phil Conrad

<u>INFORMATION:</u> The City of Concord would like to add some multi-use path designations to the MPO's Comprehensive Transportation Plan (CTP) Index. The City has already incorporated this information into their own locally adopted plans. At the January meetings, the Town of Spencer added some CTP links to the highway map. Those segments are now proposed as part of the CTP Index. A summary of the Index changes is included as attachment 2.

Page 1 Printed on 3/24/24

ACTION / RECOMMENDATION: 1) Receive a report on the proposed CTP Amendment; and 2) Consider releasing the CTP Index amendments for public comment.

THIS CONCLUDES THE CONSENT AGENDA

3) Approval of January 24, 2024 minutes TAC Chair Barnhardt

4) FY 2024-2033 MTIP Modification #3

Phil Conrad

INFORMATION: MPO staff typically brings amendments or modifications from recent NCDOT Board of Transportation agendas to the TCC/TAC for consideration. The first project modifications are statewide project additions: M-0563E. The second project modification is the delay of construction to FY 25 for the Brenner Avenue intersection project (HL-0049). The second project modification is to delay construction to FY 26 for the second platform and pedestrian underpass at the Salisbury Amtrak Station (P-5726). The third project modification is to delay to FY 25 for the Norfolk Southern Crossover Relocation (P-5726B). The fourth project is to add right-of-way and utilities for the Division 9 ADA intersection improvements (BO-2409). The fifth project is to add right-of-way and utilities for the Division 10 ADA intersection improvements (BO-2410). The sixth project is to delay right-of-way to FY 24 for the Beth Page Road sidewalk project. The seventh project is to delay construction to FY 25 for the Little Texas Road sidewalk project. The eighth project is to delay construction to FY 26 for the NC 49/Zion Church Road RCI (HS-2010H). The ninth project is to delay construction to FY 26 for the Piedmont Corridor trains and maintenance facility (P-5719C). Attachment 4 is a resolution modifying the MTIP for these projects. The new STIP was effective October 1, 2023.

ACTION/RECOMMENDATION: 1) Receive a report on modification #3 to the FY 2024-2033 MTIP; 2) Discuss; and 3) Consider endorsing modification #3 to the FY 2024-2033 MTIP.

5) 2024 Draft Local Priority Methodology

Phil Conrad

INFORMATION: NCDOT staff has indicated that Session Law 2012-84 requires the Department to develop a process for standardizing or approving MPO local input methodology. Given recent changes in the way that points can be flexed between tiers, MPO staff submitted a draft of the Cabarrus-Rowan local input methodology to NCDOT for content review. Because the content did not change, the NCDOT staff granted conditional approval to the MPO's methodology on February 28th subject to public input and MPO Board approval. The local priority methodology is included as attachment 5.

Page 2 Printed on 3/24/24

<u>ACTION/RECOMMENDATION</u>: 1) Receive a report on the Draft 2024 Local Priority Methodology; 2) Discuss; and 3) Consider adopting the Draft Local Priority Methodology as presented.

6) FY 2024-2025 DRAFT UPWP

Phil Conrad

INFORMATION: Each year the Cabarrus-Rowan MPO develops and adopts a unified planning work program (UPWP). The UPWP is the MPO budget and follows the state fiscal year 2024-2025 and is included as attachment 6A. The UPWP identifies the planning tasks, responsible agencies, and funding sources for regional transportation planning activities to be conducted within the planning area during the next fiscal year. These projects include MPO planning activities undertaken by local agencies, the N.C. Department of Transportation, and a line item for Regional Model and MTP Maintenance. In the fall of 2023, the NCDOT indicated that the allocation in FY 25 to the MPO is \$471,775. There is no more unobligated balance for PL funds to MPO's in NC. As part of the UPWP, the Federal government is requiring all MPO's to certify their transportation planning process on an annual basis. Attachment 6B is a checklist for the CR MPO to certify the MPO transportation planning process. The local match table is included as attachment 6C and the resolution adopting the UPWP is included as attachment 6D.

<u>ACTION/RECOMMENDATION</u>: 1) Receive a report on the FY 2024-2025 UPWP; 2) Discuss, 3) Consider certifying the CR MPO transportation planning process with resolution 6B; and 4) Consider adopting the FY 2024-2025 UPWP with resolution 6D.

7) CMAQ Project Funding

Phil Conrad

INFORMATION: CMAQ or Congestion Mitigation and Air Quality funds are a federal funding source for areas designated non-attainment by the EPA. CMAQ funds require a local sponsor and a 20 percent local match. Eligible projects must demonstrate an emissions reduction benefit to the local area. NCDOT issued a call for new project applications for a continuous process with quarterly deadlines that began in 2023. The MPO received submitted a total of 6 CMAQ projects, with 5 already funded previously with CMAQ funds. This list is attachment 7A. The TCC has recommended funding the Old Concord Road sidewalk (C-5603D), which is seeking construction authorization this April (next month). NCDOT staff has indicated that the MPO must prioritize the remaining projects in order to be considered for funding. The TCC has recommended a subcommittee to handle this task. Attachment 7B is a resolution of support for funding for this existing CMAQ project.

Page 3 Printed on 3/24/24

<u>ACTION/RECOMMENDATION:</u> 1) Receive a report on the CMAQ Project submittals; 2) Discuss; and 3) Consider endorsing the CMAQ Project submittal as presented.

8) Reports / MPO Business

Phil Conrad / TAC Members

- ➤ Local Reports NCDOT Division 9 & 10
- Strategic Initiatives/CMAQ/CRP Program Update
- Special Study Update Town of China Grove
- > P7.0 Schedule May 2024 Quantitative Data Release
- 2024 Bicycle and Pedestrian Planning Grant Applications Deadline March 25th
- > Bike and Ped Demonstration Planning Studies

9) Information Items

Phil Conrad

- Rider and Salisbury Transit Ridership
- ➤ NC Transportation Summit May 21-22
- ➤ 2024 Litter Sweep April 13-27
- SPOT Mobility and SPOT Safety Analysis

Next meeting: April 24, 2024

- Agenda items for April TAC meeting

Page 4 Printed on 3/24/24





NORTH CAROLINA STATE ETHICS COMMISSION

SAMPLE¹

ETHICS AWARENESS & CONFLICT OF INTEREST REMINDER

(to be read by the Chair or his or her designee at the beginning of each meeting)

In accordance with the State Government Ethics Act, it is the duty of every [Board] member to avoid conflicts of interest.

Does any [Board] member have any known conflict of interest with respect to any matters coming before the [Board] today?

If so, please identify the conflict and refrain from any participation in the particular matter involved.

Rev 12-13-12

Page 6 Printed on 3/24/24

¹ N.C.G.S. §138A-15 (e): "At the beginning of any meeting of a board, the chair shall remind all members of their duty to avoid conflicts of interest under [Chapter 138A]." There is no set language required by the Act. Specific language can and should be tailored to fit the needs of each covered board as necessary.

#2 (3/27/24)

CRMPO CTP INVENTORY AND RECOMMENDATIONS (AMENDED DATE March XX, 2024)

				HIGH	IWAY	1												
							2013 Ex	isting Sy	/stem		2040 Proposed System							
								Speed	Existing		2040	2040	Proposed			СТР		
				Dist.	Cros	s-Section	ROW	Limit	Capacity	2013	AADT	AADT	Capacity	Cross-	ROW	Classifi-		Other
Local ID	Facility	Section (From - To)	Jurisdiction	(mi)	(ft)	lanes	(ft)	(mph)	(vpd)	AADT	E+C	with MTP	(vpd)	Section	(ft)	cation	Tier	Modes
	NC 49	George Liles Blvd (SR 1309) - Old Charlotte Rd (SR 1157)	Concord	1.1	48	4D	150	55	35100	20000	36900	27200	30800	4-B	220	В	Sta	МВ
	Cabarrus Ave (SR 1002)	Old Charlotte Rd - Kerr St	Concord	0.5	40	2	60	35	11100	13000	37600	18000	14000	2-J	90	В	Sub	MB
	Cox Mill Rd (SR 1448)	Poplar Tent Rd (SR 1394) - Rocky River	Cabarrus County	1.5	18	2	40	55	13100	6200	10400	9800	13200	3-C	80	Min	Sub	MB
	Cox Mill Rd (SR 1448)	Rocky River - Christenbury Pkwy (SR 1447)	Concord	0.8	20	2	60	55	13600	6200	17400	8800	13200	3-C	80	Min	Sub	MB
	Five Row Rd	Long Ferry Rd (SR 2120) - Hackett St (SR 2124)	Spencer	0.4	18	2	60							2-A	60	Min	Sub	1
	Flowes Store Rd (SR 1132)	NC 24/27 - US 601	Cabarrus County	3.0	24	2	60	45	14600	3200	-	5100	14600	3-A	90	Maj	Sub	MA
	Hackett St (SR 2124)	Five Row Rd - Martin Luther King Jr. Ave Ext	Spencer	0.5	18	2	60							2-A	60	Min		1
	Harris Rd (SR 1449)	Meck Co - Odell School Rd (SR 1442)	Concord	3.4	22	2	50	45	11800	13000	5900	25300	36600	4-D	110	В	Sub	MB
	Lake Concord Rd	Church St (SR 2287)- Burrage Rd	Concord	0.3	50	4	60	35	22200	11000	22900	17000	22200	5-A	110	В	Sub	MB
	Lake Concord Rd	Burrage Rd - NC 3 (Branchview Dr)	Concord	0.7	60	4D	50- 90	35	24300	11000	19000	14000	24300	4-D	110	В	Sub	MB
	Lincoln St (Rutherford St)	Chestnut Dr - Wilshire Ave (SR 1157)	Concord	1.4	24	2	60	25	10000	1900	6300	2100	10200	2-E	60	Min	Sub	MB
	Martin Luther King, Jr Ave Ext	Long Ferry Rd (SR 2120) - Hackett St (SR 2124)	Spencer	2.0	-	-	-	-	-	-	-	5200	10200	2-G	85	Min	Sub	ĺ
	Morehead Rd (SR 1300)	Concord City Limits - US 29 (Concord Pkwy)	Concord	0.9	48	4D	110	45	11800	14000	22000	14600	28100	4-D	110	В	Sub	MB
	Odell School Rd (SR 1442)	Poplar Tent Rd (SR 1394) - NC 73 (Davidson Hww)	Concord	1.5	22	2	40	45	11800	7700	12500	16400	36600	4-D	110	В	Sub	MB
	Old Salisbury Rd (SR 1002)	NC 3 - Concord City Limits	Concord	1.3	24	2	60	35	10200	7000	111000	11800	28100	4-B	130	В	Sub	MA
	Old Salisbury Rd (SR 1002)	Concord City Limits - Penninger Rd (SR 2113)	Cabarrus County	1.4	22	2	50	45	11800	5500	5500	8500	16000	4-B	130	В	Sub	MA
	Powder St	Cabarrus Ave (SR 1002) - Corban Ave	Concord	0.1	24	2	45	35	10200	ī	-	600	12700	3-C	80	Min	Sub	MB
	Rock Hill Church Rd (SR 1414)	US 29 (Cannon Biva) - Weddington Rd (SR	Concord	0.8	24	2	60	45	12200	12000	19100	10900	35100	4-D	110	В	Sub	MB
	Rock Hill Church Rd (SR 1414)	Weddington Rd (SR 1431) - Poplar Tent Rd (SR 1394)	Concord	1.2	22	2	60	35	9900	3500	6600	6600	12700	3-C	80	Min	Sub	МВ
EB-5732	Weddington Rd (SR 1431)	Bruton Smith Blvd (SR 2894) - Reuben Linker Rd (SR 1438)	Concord	1.2	70	4D	100	45	35100	-	-	25900	35100	4-D	110	В	Sub	МВ

CTP Street Appendix Change Summary

Appendix Additions

Flowes Store Rd

Facility Type Change

- Buffalo Ave (Minor Thoroughfare → 2-lane Major)
- Cabarrus Ave from US 29 -- US 601 (Boulevard --> Multi-lane Major)
- Cabarrus Ave from US-601 to Church St (Boulevard --> 2-lane Major)
- Central Dr (Major Collector --> Minor Thoroughfare)
- Central Dr Ext (Minor Thoroughfare --> Major Collector)
- Copperfield Blvd (Other Major --> Multi-lane Major)
- Cox Mill Rd (Minor Thoroughfare --> 2-lane Major)
- Flowes Store Rd (Other Major Thoroughfare -> 2-lane Major)
- International Dr (Boulevard --> 2-lane Major)
- Kannapolis Hwy (Other Major --> 2-Lane Major)
- McGIll Ave (Minor Thoroughfare --> 2-Lane Major)
- Morehead Rd (Other Major → Boulevard)
- NC 3 (Boulevard --> Multi-lane Major)
- Old Airport Rd (Minor Thoroughfare --> 2-Lane Major)
- Rock Hill Church Rd (Minor Thoroughfare --> 2-Lane Major)
- Union St (Minor Thoroughfare --> 2-Lane Major)
- US 601 (Other Maj --> Boulevard)
- Zion Church Rd (Minor Thoroughfare --> 2-Lane Major)
- Zion Church Rd E (Minor Thoroughfare --> 2-Lane Major)

Multi-Use Path Designation Added

- Cabarrus Ave (Old Charlotte Powder St)
- Cox Mill Rd (Poplar Tent Rd Christenbury Pkwy)
- Flowes Store Rd (Zion Church Rd Irish Buffalo Creek)
- Harris Rd (Meck Co -- Odell School Rd (SR 1442)
- Lake Concord Rd
- Morehead Rd (Performance Dr -- US 29)
- NC-49 (Old Charlotte Rd -- George Liles Blvd/Stough Rd)
- Odell School Rd (NC 73 -- Poplar Tent Rd)
- Old Salisbury-Concord Rd (NC 3 -- Penninger Rd)
- Pitts School Rd
- Powder St (Cabarrus Ave Corban Ave)
- Lincoln/Rutherford St (Irish Buffalo Creek Wilshire Ave)
- Rock Hill Church Rd (Weddington Rd -- US 29)
- Weddington Rd (Rueben Linker Rd Bruton-Smith Blvd)

Status Change

- Derita Rd (Projected → Existing)
- Flowes Store Rd (Existing → Projected)

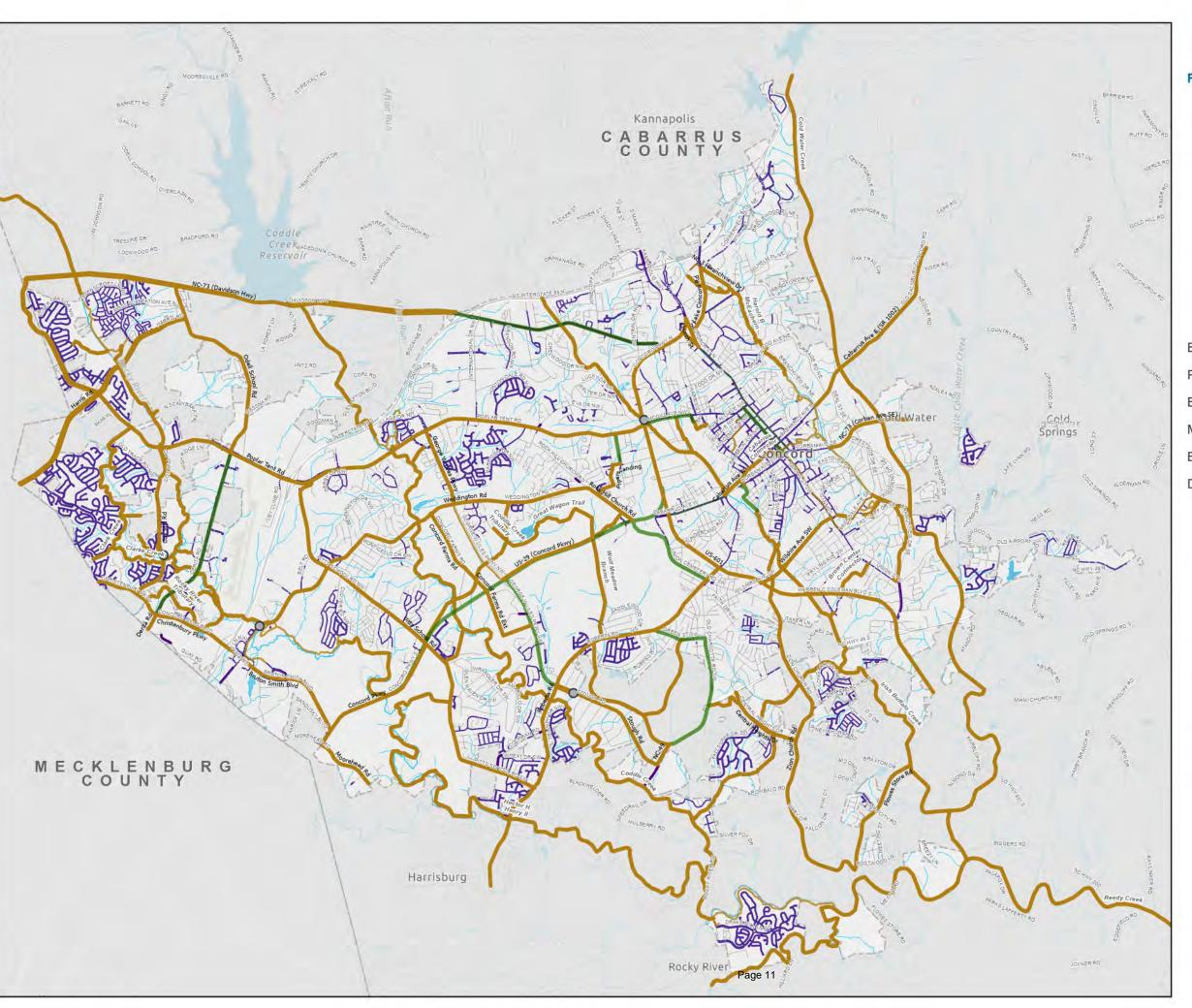
Page 8 Printed on 3/24/24

	THOROUGHFARE INDEX		E	XISTING	1	2023	-2024	COMMENTS
			New		Dist	Cross-	ROW	-
Facility & Segment	From - To	Loc	Location	lanes	(mi)	Section	(ft)	Multi-Use Corridor
ARCHIBALD RD (SR 1153)	Rocky River Rd Zion Church Rd	con		2	1.11	2-A / ADQ		
BEARD RD EXT.	Mecklenburg Co Christenbury Pkwy	con	Y		0.86	3-C	80	
BROOKWOOD AV	Church St Burrage Rd	con		2	1.05	3-C	80	MB
BRUTON SMITH BOULEVARD (SR 2894) BRUTON SMITH BOULEVARD (SR 2894)	US 29 ZMAX Raceway	con		4	0.60	6-F	130 130	MB MB
BUFFALO AV	ZMAX Raceway I-85 McGill Ave Church St	con		5 2	1.44 0.22	6-F 2-G	85	WIB
BURRAGE RD	Old Salisbury-Concord Rd Brookwood Ave	con		2	0.22	2-G 2-E	60	
BURRAGE RD	Brookwood Ave NC 3 (Branchview Dr)	con		2	1.25	2-E	60	
BURRAGE RD	NC 3 (Branchview Dr) Lake Concord Rd	con		2	0.55	2-E	60	
CABARRUS AV (SR 1002)	US 29 US 601	con		4	0.24	5-A	100	
CABARRUS AV (SR 1002)	US 601 Old Charlotte Rd	con		4	0.82	2-J	90	
CABARRUS AV (SR 1002)	Old Charlotte Rd Powder St	con		2	0.30	2-J	90	MB
CABARRUS AV (SR 1002)	Powder St Kerr St	con		2	0.21 0.57	2-J 2-J	90 90	
CABARRUS AV (SR 1002) CABARRUS AV (SR 1002)	Kerr St NC 73 (Church St) NC 73 (Church St) NC 3 (Branchview Dr)	con		2	0.76	2-J	90	
CALDWELL CONNECTOR	Weddington Rd Ext - US 29	con	V		2.02	4-D	110	
CALDWELL CONNECTOR	Hudspeth Rd (SR 1302) US 29 (Concord Pkwy)	con	1	2	0.9	4-D	100	
CENTRAL DR NW	NC 73 - US 29	con		2	0.28	3-C	80	
CENTRAL DR NW	NC 73 Mills Ave	con		2	1.06	3-C	80	
CENTRAL DR NW	US 29 McGill Ave	con		2	0.84	3-C	80	
CENTRAL DR NW	McGill Ave End/Central Dr EXT	con		2	0.37	2-Н	75	
CENTRAL DR EXT	Central Dr NW Epworth St NW	con	Y		0.18	2-Н	75	
CHESTNUT DR	Lincoln St NC 73 (Union St)	con		2	0.23	2-E 4-D / ADQ	60 110	MB
CHRISTENBURY PKWY (SR 1447) CHRISTENBURY PKWY (SR 1447)	Derita Rd (SR 1445) Cox Mill Rd (SR 1448) Cox Mill Rd Millstream Ridge	con		2	0.39	4-D/ADQ 4-D	110	MB
CONCORD MILLS BLVD (SR 2894)	Derita Rd I-85	con		4	1.08	6-F	130	MB
COPPERFIELD BLVD	I-85 NC 3 (Branchview Dr)	con		5	1.71	5-A / ADQ	100	
CORBAN AV	Powder St NC 73 (Church St)	con		2	0.77	2-Н	75	
COUNTRY CLUB	NC 3 (Branchview Dr) US 29 (Concord Pkwy)	con		2	0.61	3-C	80	
COX MILL RD (SR 1448)	Poplar Tent Rd (SR 1394) Rocky River	cab		2	1.52	3-C	80	MB W. Side
COX MILL RD (SR 1448)	Rocky River Christenbury Pkwy (SR 1447)	con		2	0.75	3-C	80	MB W. Side
CRESTMONT DR (SR 2643)	Old Airport Rd (SR 2635)- NC 73	con		2	2.00	2-C 4-C	50	W/ SHARROWS
DERITA RD (SR 1445) DERITA RD (SR 1445)	Poplar Tent Rd Concord Mills Blvd Concord Mills Blvd - Meck. County	con		2	2.54 0.24	4-C	110 110	MB
DICKENS PL EXT	Copperfield Blvd Penninger Rd	con	Y		1.77	3-C	80	MB
FLOWES STORE RD	Zion Church Rd Irish Buffalo Creek	cab	•	2	1.73	3-A/ADQ	60	MA
FLOWES STORE RD	Irish Buffalo Creek US-601	cab		2	1.13	3-A	60	
GEORGE LILES PKWY	Poplar Tent Rd I-85	con		4	0.58	4-A	180	
GEORGE LILES PKWY (SR 1430)	Weddington Rd Poplar Tent Rd	con		4	1.07	4-A / ADQ	180	MA
GEORGE LILES PKWY	US 29 (Concord Pkwy) Weddington Rd (SR 1431)	con		4	1.27	4-A	180	
GEORGE LILES PKWY (ROBERTA CHURCH RD)		con		2	1.70	4-A	180 180	MA
GEORGE LILES PKWY (STOUGH RD) HARRIS RD (SR 1449)	NC 49 Roberta Rd Meck Co Odell School Rd (SR 1442)	con		2	1.84 3.37	4-A 4-D	110	MA MB
INTERNATIONAL DR (SR 1429)	Poplar Tent Rd (SR 1394) - NC 73 (Davidson Hwy)	con		2.	1.39	2-L	80	MB
INTERSTATE 85	Mecklenburg Co NC 73 (Davidson Hwy)	con		8	6.36	8-B	250	
INTERSTATE 85	NC 73 (Davidson Hwy) Centergrove Rd (SR 2114)			4	5.29	8-B	250	
KANNAPOLIS HWY (SR 1008)	I-85 US 29	con		2	1.16	3-B	80	
KANNAPOLIS HWY (SR 1008)	I-85 Winecoff School Road			2		3-B	80	
KERR ST	McGill Av Cabarrus Av (SR 1002)	con		2	1.00	2-Н	75	
LAKE CONCORD RD	Burrage Rd NC 3 (Branchview Dr)	con		5	0.65	4-D/ADQ	110	MB
LAKE CONCORD RD	Church St (SR 2287) Burrage Rd	con		4	0.3	5A	110 60	MB
LINCOLN ST / RUTHERFORD ST LINCOLN ST / RUTHERFORD ST	Chestnut Dr Irish Buffalo Creek Irish Buffalo Creek Wilshire Ave	con		2	1.40	2-E 2-E	60	MB
MCGILL AVENUE	US 29 RailRoad	con		4	0.41	3-C/ADO	80	MB SIDEWALK/BIKE LANE ONE SIDE
MCGILL AVENUE	Railroad Spring St / Buffalo Av	con		2	0.83	2-E	60	IND SIDE WALKIDING LAVE ONE SIDE
MOREHEAD RD (SR 1300)	Harrisburg City Limits/Patricia Ave Concord City Limits (Performance Dr)	cab		3	1.31	4-D	110	
MOREHEAD RD (SR 1300)	Concord City Limits (Performance Dr) US 29 (Concord Pkwy)	con		4	0.73	4-D	110	MB: E. Side
MOREHEAD RD (SR 1300)	US 29 Caldwell Rd Ext	con		2	0.65	4-D	110	
NC 3 (BRANCHVIEW DR)	Lake Concord Rd Kannapolis City Limits (I-85)	con		2	0.60	4-D	135	
NC 3 (BRANCHVIEW DR)	Bradley St Lake Concord Rd	con		3	0.44	4-D	135	MB
NC 3 (BRANCHVIEW DR)	Bradley St NC 73 (Corban Av SE)			2	3.12	4-D	110 200	
NC 3 (BRANCHVIEW DR) NC 3 (S UNION ST)	NC 73 (Corban Av SE) Old Airport Rd (SR 2635) US 601 (Warren C. Coleman Blvd) Old Airport Rd (SR 2635)	con		2	2.33 0.51	4-A 5-A	100	
NC 3 (5 UNION ST)	105 out (warren C. Coleman Bivd) - Old Airport Rd (SK 2635)	con		2	0.51	J-A	100	

Page 9 Printed on 3/24/24

						1		T
NC 49	Cold Springs Rd US 601	con			3.54	4-B / ADQ	200	
NC 49	US 601 Zion Church Rd	con		4	1.63	4-B / ADQ	200	
NC 49	Zion Church Rd - Old Charlotte Rd	con		4	1.22	4-B / ADQ	200	
NC 49	Old Charlotte Rd Old Charlotte Rd	con		4	1.09	4-B / ADQ	200	MD MW CC
NC 49	Old Charlotte Rd George Liles Blvd (Stough Rd)	con		4	0.39	4-B / ADQ	200	MB NW. Side
NC 49	George Liles Blvd (Stough Rd) Coddle Creek			4	0.36	4-B / ADQ	200	
NC 73 (CHURCH ST)	US 29 Davidson Dr	con		4	0.37	4-D	110	
NC 73 (CHURCH ST)	Davidson Dr Winecoff Ave	con		4	0.95	4-D / ADQ	110	
NC 73 (CHURCH ST)	Winecoff Ave Douglas Av	con		3	0.38	3-C	80	
NC 73 (CHURCH ST)	Douglas Av Cabarrus Av	con		2	0.95	3-C	80	
NC 73 (CHURCH ST)	Cabarrus Av Corban Av	con		2	0.17	3-C	80	
NC 73 (CORBAN AVE)	Church St NC 3	con		2	0.58	3-C	80	
NC 73 (DAVIDSON DR)	Church St US 29	con		2	0.27	4-D	110	
NC 73 (DAVIDSON HWY)	US 29 I 85	con		2	2.81	4-D	110	
NC-73 (DAVIDSON HWY)	I-85 - Poplar Tent Rd (SR 1394)	cab		2	6.07	4-D	110	MB
NC 73 (MT PLEASANT HWY)	NC 3 Crestmont Dr	con		2	1.47	4-F	100	MB
ODELL SCHOOL RD (SR 1601)	NC 73 Poplar Tent Rd	cab		2	2.84	4-D	110	MB W. Side
OLD AIRPORT RD (SR 2635)	NC 3 Crestmont Dr	con		2	0.87	3-C	80	
OLD AIRPORT RD (SR 2635)	Crestmont Dr NC 49	con		2	2.41	3-C	80	
OLD CHARLOTTE RD	Cabarrus Av US 601	con		2	1.10	3-C	80	
OLD CHARLOTTE RD (SR 1335, SR 1157)	US 601 Roberta Rd	con		2	0.32	4-D	110	
OLD SALISBURY-CONCORD RD (SR 1002)	NC 3 Penninger Rd	con		2	1.33	4-B	130	MA
PENNINGER RD (SR 2113)	Old Salisbury - Centergrove Rd			2	2	3-C	80	
PENNINGER RD (SR 2113)	Centergrove Rd Old Salisbury-Concord Rd (SR 1002)	cab		2	0.9	3-C	80	
PITTS SCHOOL RD (SR 1305)	Poplar Tent US 29			2	2.49	4-D	110	MB
PITTS SCHOOL RD (SR 1305)	Roberta Rd US 29	con		2	2.83	4-D	110	MB W. Side
POPLAR TENT RD (SR 1394)	NC 73 Derita Rd	con		2	4.22	4-D	110	MB
POPLAR TENT RD (SR 1394)	Derita Rd (SR 1445) Woodhaven Place			2	1.54	4-D	110	MB
POPLAR TENT RD (SR 1394)	Woodhaven Place George Liles Pkwy (SR 1430)	con		2	1.35	4-D	110	MB S. Side
POPLAR TENT RD (SR 1394)	George Liles Pkwy – US 29	con		2	3.09	4-D	110	MB S. Side
POWDER ST SW	Cabarrus Ave - Corban Ave	con		2	0.07	3-C	80	MB
QUAY RD (SR 1446)	Quay Rd Ext Carolina Lilly	con		2.	0.88	3-C	80	
OUAY RD EXT.	Ouav Rd - Old Holland Rd	ton	v		0.17	3-C	80	
ROBERTA RD (SR 1304)	Old Charlotte Rd George Liles Pkwy (Roberta Church Rd)	con	•	2	2.57	4-D	110	MB N. Side
ROBERTA RD (SR 1304)	George Liles Pkwy (Roberta Church Rd) Pitts School Rd	con		2	1.44	4-D	110	MB N. Side
ROCK HILL CHURCH RD (SR 1414)	Poplar Tent Rd Weddington Rd	con		2	1.19	3-C	80	
ROCK HILL CHURCH RD (SR 1414)	Weddington Rd US 29	con		2	0.76	4-D	110	MB E. Side
ROCKY RIVER RD (SR 1414)	NC 49 Pharr Mill Rd	con		2	3.91	4-D	110	THE ENGINE
UNION CEMETERY RD	Old Charlotte Sunderland Rd	con		2	0.78	2-E	60	
UNION CEMETERY RD RELOCATION	Sunderland RdUS 29 (Rock Hill Church Rd Ext Relocation)	con	Y		0.78	2-E	60	
UNION ST S	Corban Av Manor Av	con		2	1.72	2-E	60	
UNION ST S	Manor Av NC 3	con		2	0.68	3-C	80	
US 29 (CONCORD PKWY)	I-85 Church St	Con		4D	0.82	6-F	130	
US 29 (CONCORD PKWY)	Church St Central Av			4D	0.95	6-F	130	MB
US 29 (CONCORD PKWY)	Central Av Poplar Tent Rd	aan		4	0.85	6-F	130	MB
US 29 (CONCORD PKWY)	Poplar Tent Rd US 601	con		4	1.04	6-F	130	MB
US 29 (CONCORD PKWY)	US 601 Cabarrus Av	con		4	0.45	6-F	130	MB
US 29 (CONCORD PKWY)	Cabarrus Av Rock Hill Church Rd			4	0.45	6-F	130	MB
US 29 (CONCORD PKWY)	Rock Hill Church Rd George Liles Pkwy	con		4	1.92	6-F	130	MB N. Side
US 29 (CONCORD PKWY)	George Liles Pkwy Pitts School Rd	con		4	1.43	6-F	130	WIB IX. Sluc
US 29 (CONCORD PKWY)		con				6-F	130	MB S. Side
	Pitts School Rd Rocky River	con		4	1.18			MB S. Side
US 29 (CONCORD PKWY)	Rocky River Bruton Smith Blvd	con		6	0.73	6-F	130	MB S. Side MB S. Side
US 29 (CONCORD PKWY)	Bruton Smith Blvd Morehead Rd	con		6	0.24	6-F		IVID 5. Side
US 29 (CONCORD PKWY)	Morehead Rd Mecklenburg Co			6	0.26		150	MA
US 601 (WARREN COLEMAN BLVD)	NC 3 Flowes Store Rd			2	1	4-D	110	
US 601 (WARREN COLEMAN BLVD)	NC 3 US 29			2	4	4-D	110	MA
WEDDINGTON RD (SR 1431)	Old Holland Rd Bruton Smith Blvd	con		2	0.42	4-D	110	Man
WEDDINGTON RD (SR 1431)	Bruton Smith Blvd Ruben Linker Rd	con		4	1.20	4-D	110	MB
WEDDINGTON RD (SR 1431)	Ruben Linker Rd Rock Hill Ch Rd			2	4.61	4-D	110	MB
WILSHIRE AVE (SR 1157)	Old Charlotte Rd US 601	con		2	0.94	4-D	110	
WILSHIRE AVE (SR 1157)	US 601 Union St	con		2	1.32	4-D	110	MB
WILSHIRE AVE EXT (SR 1157)	Union St NC 3	con	Y		0.68	4-D	110	
						1 2 0	80	İ
WINECOFF SCHOOL RD (SR 1790)	NC 73 I-85	con		2	0.62	3-C		
WINECOFF SCHOOL RD (SR 1790) WINECOFF SCHOOL RD (SR 1790)	NC 73 I-85 Linker Ave S Ridge Rd	con		2	0.94	3-C	80	
WINECOFF SCHOOL RD (SR 1790) WINECOFF SCHOOL RD (SR 1790) ZION CHURCH RD (SR 1482,1155,1153)	NC 73 I-85 Linker Ave S Ridge Rd NC 49 Flowes Store Rd				0.94 3.75	3-C 3-C	80 80	MB
WINECOFF SCHOOL RD (SR 1790) WINECOFF SCHOOL RD (SR 1790)	NC 73 I-85 Linker Ave S Ridge Rd			2	0.94	3-C	80	MB MB

Page 10 Printed on 3/24/24



BICYCLE / PEDESTRIAN RECOMMENDATIONS Proposals that address identified needs through 2050



City of Concord

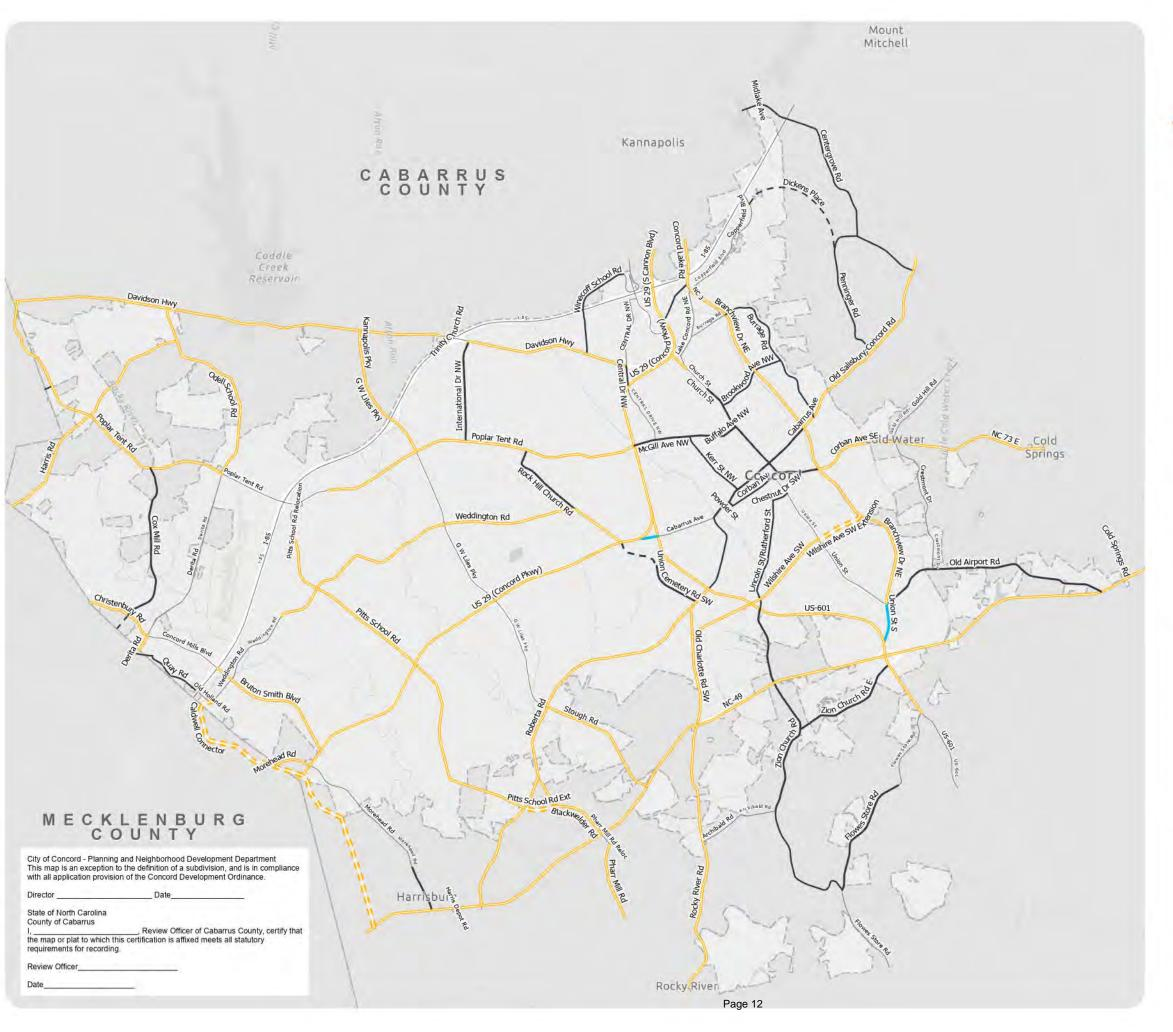
Comprehensive Transportation Plan

Ricycle and Pedestrian Features

bicycle and Pe	destrian re	atures	
	Proposal ID#	Existing P	ropose
Bicycle	#		
Pedestrian	#		
Bicycle and Pedestrian	#		
Multiuse Path	#		
Bicycle and Pedestrian Bridge	• •	0	0
Denotes Highway Incidenta			
Other Featur			
	Studied Re	aada	
A	Studied R	Jaus	1
1	MPO Bour	dary	/ \
	RPO Boun	dary	N
0 0.38 0.75 1.5	2.25	3	
	t 3 of 3	Miles	
COMPREHENSIVE TF FOR THE CITY OF CO OF THE CABARRUS-F PLANNING ORGANIZ Official Transportation Pla NC GENERAL STATUTE 136-66.2 ar This the Da	RANSPORTA DNCORD AN ROWAN ME ATION (CRI n Map approved puind The City of Conci	ID PORTION TROPOLITA IPO). Transulant to the ord Code of Ordina 24.	NS AN nces.
Location: City of Concord, Cabarrus County, North C Townships 1, 2, 3, 4, 5, 11, 12	Carolina	Office of the Cit City of Concord 35 Cabarrus Av Concord, NC 28 (701) 920-5205	
Prepared by: City of Concord Transpo			
OFFICIAL TRANSP	ORTATION PLAN I	IAP	
This the Day			
CITY C	sportation Departm OF CONCORD H CAROLINA	ent	
ATTEST:	-		
Kim J. Deason, City Cler	rk William	C. Dusch, Mayor	
This map is an exception to the definition	on of a subdivision of	of land.	

Transportation Director

Printed on 3/24/24



FACILITY TYPES


Facility classifications for mobility and control of access planning through 2050



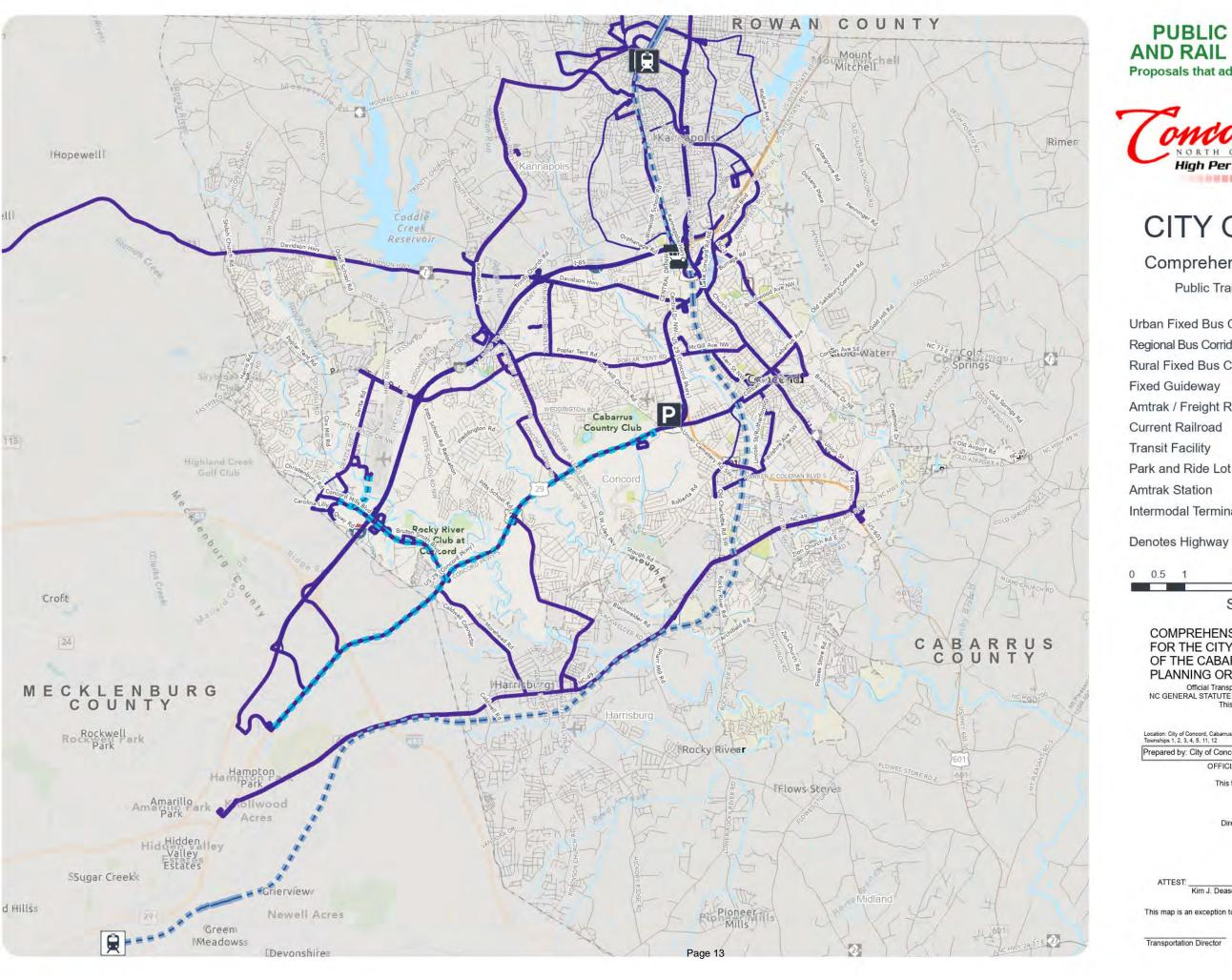
CITY OF CONCORD

Comprehensive Transportation Plan

Facility Types and Control of Access (Listed in Order of Mobility Function)



Printed on 3/24/24



PUBLIC TRANSPORTATION AND RAIL RECOMMENDATIONS

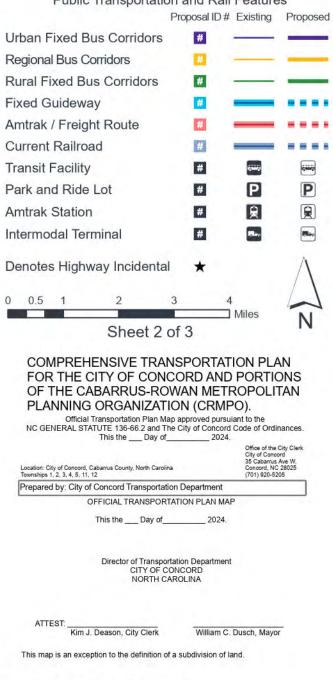
Proposals that address identified needs through 2050



CITY OF CONCORD

Comprehensive Transportation Plan

Public Transportation and Rail Features



Printed on 3/24/24

MINUTES

TRANSPORTATION ADVISORY COMMITTEE

Wednesday, January 24, 2024

NC Research Campus Kannapolis City Hall 401 Laureate Way Kannapolis, NC 28081

<u>Members</u> <u>Others</u>

Terry Crawford	City of Concord	Phil Conrad	CRMPO Director	
Greg Edds	Rowan County	Brett Canipe	NCDOT Div 10	
Karen Alexander	City of Salisbury	Pat Ivey	NCDOT Div 9	
Justin Simpson	Town of Mount Pleasant	Loretta Barren	FHWA	
Mike Tallent	Town of Midland	Phillip Craver	NCDOT Div 9	
Brittany Barnhardt	Town of Granite Quarry	Albert Smith	East Spencer	
Steve Miller	Town of Spencer	Emily Stupka	NCDOT-TPD	
Steven Rosenburgh	NCDOT Board	Scott Miller	NCDOT Div 10	
Lee Withers	Town of China Grove	Wayne Starnes	Town of China Grove	
Delores High	Town of East Spencer	Wilmer Melton	City of Kannapolis	
Ryan Dayvault	City of Kannapolis	Connie Cunningh	am CRMPO Staff	
Meredith Bare Smith	Town of Landis	Tamara Sheffield	City of Salisbury	
Dillon Brewer	Town of Rockwell	Brian Murphy	NCDOT	
Randall Barger	Town of Faith	Andy Bailey	NCDOT-TPD	
		Dale Peeler	Town of Faith	
		Karla Foster	Rowan Chamber	
		NC Senator Carl	Ford & Mrs. Angela Ford	
		Rep Harry Warre	n NC House	
		Diamond Staton Williams NC House		

Call to Order

The meeting of the Cabarrus Rowan MPO TAC was called to order at approximately 6:10 pm by TAC Chairman Brittnay Barnhardt. Chairman Barnhardt welcomed those in attendance and asked all present to recite the Pledge of Allegiance to a flag displayed on the screen. At that time, CRMPO Director Phil Conrad thanked the Town of Midland for a meal that was served prior to the start of the meeting. TAC Chairman Barnhardt continued by calling the roll of eligible voting TAC members and determined that a quorum had been met. Chairman Barnhardt then requested that all those in attendance, to please introduce themselves to the group.

CRMPO Executive Director Phil Conrad welcomed the group and read the NC State Ethics Commission Ethics Awareness and Conflict of Interest requirement and stated that should a

Page 14 Printed on 3/24/24

conflict arise during any part of the meeting; members should recuse themselves from that portion of the meeting.

At this time, CRMPO Director Phil Conrad welcomed NC Senator Mr. Carl Ford and his wife Mrs. Angela Ford, NC House Representative Harry Warren, NC House Representative Mrs. Diamond Staton-Williams and current NC Transportation Board member Mr. Steven Rosenburgh. Director Conrad asked for any comments from our representatives. Senator Ford addressed the group and reported that the Senate will be back in session in April and even though it is anticipated to be a short session lots of things are going on with transportation in our State and new initiatives will be coming soon.

Representatives Warren and Staton-Willims echoed Senator Ford's information and reported they are working with the cities and towns in their areas to secure more transportation projects and funding.

NCDOT Board Member Rosenburgh thanked the CRMPO for inviting him and reported he is visiting the MPO's to ascertain what the true needs are of each MPO. He too reported that a lot is happening with transportation in the State and the Board is looking for ways to improve NCDOT and how projects are funded and completed. NCDOT Board Member Rosenburgh talked about funding options and cost increases and how they are affecting getting projects completed. In closing Member Rosenburg thanked Director Conrad and the CRMPO for the good job they do for the Cabarrus Rowan MPO and for communicating with him regarding the CRMPO.

Chairman Barnhardt proceeded on with the meeting and asked for any Chamber of Commerce updates. Karla Foster with the Rowan Chamber reported to the members that the Chambers Legislative Breakfast would be held on February 15, 2024, the Women in Business event is scheduled to be held on March 7, 2024 and the Power and Partnership Breakfast will be held on March 21, 2024. With no other reports heard, Chairman Barnhardt asked if there were any speakers from the floor. With none being heard she moved on to the next order of business.

TAC Chairman Barnhardt asked if there were any adjustments to the meeting agenda including the Consent Agenda. Without any adjustments being heard Mrs. Meredith Bare Smith made a motion to approve the agenda including Consent Agenda as presented. Mr. Justin Simpson seconded the motion and TAC members voted unanimously to approve.

CONSENT AGENDA

All items on the consent agenda are considered routine and may be enacted by one motion. If a TAC member requests discussion on an item, the item will be removed from the consent agenda and considered separately. The following items were presented for TAC consideration on the Consent Agenda:

RIDER Transit Program of Projects

The RIDER Transit System's Program of Projects (POP) is a list of proposed FTA grant requests to support the operations of RIDER Transit in Fiscal Year 2024. RIDER Transit has elected to use the CRMPO Public Involvement procedures to process their annual requirement.

Page 15 Printed on 3/24/24

CRMPO Smoothed Area Boundary

The Census Bureau recently released the new urbanized areas (UZA) for the United States. The UZA for the Cabarrus Rowan MPO grew significantly in Cabarrus and Rowan counties and is required to confirm where the Smoothed Area Boundary will be located. A map of the new smoothed area boundary was included in the packets.

CTP Amendment

The Town of Spencer would like to add a connection between Long Ferry Road and Hackett Street as a proposed minor thoroughfare to the CRMPO's Comprehensive Transportation Plan (CTP). The Town has already incorporated this connection as part of their locally adopted plans. A map of the area was included in the packets. .

THIS CONCLUDES THE CONSENT AGENDA

Approval of October 25, 2023 Minutes

Chairman Barnhardt called members' attention to the minutes from the October 25, 2023 meeting included in their meeting packets. Chairman Barnhardt asked if there were any corrections or additions to the minutes. With none being heard, Mrs. Meredith Bare Smith made the motion to approve the minutes as presented. Mr. Dillion Brewer seconded the motion and the TAC members followed with a unanimous vote to approve.

Nomination and Election of TAC Vice-Chair

CRMPO Executive Director Phil Conrad reported that the Cabarrus Rowan MPO TAC Bylaws state that a new TAC Vice-Chair must be elected each year. Director Conrad reported that the Vice-Chair will rotate to the Chair position in January 2025. He stated that the TAC would need to nominate and elect a Vice-Chair from Cabarrus County since the current Chair was from Rowan County. After some discussion, Mrs. Meredith Bare Smith nominated Mr. Ron Smith to become the 2024 Vice Chair of the CRMPO TAC. Mr. Mike Tallent seconded the motion. With no other nominations heard, by consensus the nominations were closed. The TAC members voted unanimously to approve Mr. Smith to the position of TAC Vice-Chair.

FY 2024-2033 MTIP Modification #2

Director Conrad explained to the TAC members that MPO staff typically brings amendments or modifications from recent NCDOT Board of Transportation agendas to the TCC/TAC for consideration.

The first project modifications he explained, are statewide project additions: ER5600, M-0563D, M-0563E, TC-0031, TC-0033, HS-2015DIV, HS-2015-REG, HS2015SW, M0552-ADIV, M0552-

Page 16 Printed on 3/24/24

AREG. M0552-ASW, M0552-BDIV, M0552- BREG, M0552-BSW, M0553-ADIV, M0553-AREG, M0553-ASW, M0553-BDIV, M0553-BREG, and M0553-BSW. The second project modification is the delay of construction to FY 24 for the Old Concord Road sidewalk project (C-5603D). The third project modification is to delay construction to FY 24 for the Brenner Avenue intersection project (C-5603H). The fourth project modification is to accelerate construction to FY 24 for the RCI at NC 24/27 and Pine Bluff Road (HS-2010F). The fifth project modification is to delay construction to FY 27 for the NC 73 widening west of the county line (R-5706A). The seventh project modification is to delete the East Fisher Street bridge project at the request of the City of Salisbury (HM-0001). The eighth project is to add construction in FY 24 for the Division 10 ADA intersection improvements (R-5790). The ninth project is to delay right-of-way to FY 25 for the Jake Alexander Blvd sidewalk (BL-0034). The tenth project is to delay construction to FY 25 for the track improvements, pedestrian underpass, and second platform at the Kannapolis Amtrak Station (P-5725). The eleventh project is to delay construction to FY 25 for the second platform and pedestrian underpass at the Salisbury Amtrak Station (P-5726A). The twelfth project is to add preliminary engineering for the Division 9 ADA intersection improvements (BO-2409). The thirteenth project is to add preliminary engineering for the Division 10 ADA intersection improvements (BO-2410). The fourteenth project is to delay construction to FY 27 for the Bruton Smith Blvd sidewalk project (EB5732). The fifteenth project is to delay construction to FY 31 for the George Liles Pkwy extension (R-2246A). The sixteenth project is to delay construction to FY 29 for the Poplar Tent Road widening (U-3415A). The seventeenth project is to delay construction to FY 26 for the Union Cemetery Road realignment (U-5956). The eighteenth and final project is to delay construction to FY 27 for the Derita Road widening (U-6032).

After reviewing the projects, Director Conrad called members' attention to Attachment 7 included in their packet which was a draft resolution modifying the MTIP for these projects. He closed by stating the new STIP was effective October 1, 2023.

Mrs. Karen Alexander, City of Salisbury Mayor, addressed the members regarding a project that was originally in this modification but was put on hold and removed awaiting more information requested by the TCC at their meeting on January 17, 2024. The original sixth project modification was to add a project break for the Henderson Grove Church Road railroad crossing project (Y-5500Al). Mayor Alexander explained that the City had been working with the NC Rail Division regarding this project and that the City wants to keep this project in Modification #2. Mayor Alexander stated this project modification would be a great asset for the City and their vision for future high speed rail projects. There was a lot of discussion among the Rowan County members about whether to add the project back into the modification. Mr. Pat Ivey with NCDOT Division 9 explained that the NC Rail Division has this project on their list of projects and a decision has already been made by them to close the crossing.

After all discussion or comments were heard, Mayor Karen Alexander made a motion to endorse modification #2 including project Y-5500Al from the FY 2024-2033 MTIP. Mr. Steve Miller seconded the motion and the TAC members voted unanimously to approve.

Performance Based Planning: Safety Targets

Director Conrad introduced Mr. Brian Murphy, NCODT Mobility Safety Division. Mr. Murphy provided a power point presentation to the TAC members regarding the Strategic Highway Safety Plan (SHSP). He explained the goals of the plan, with the most important one being to reduce fatalities. Mr. Murphy continued by explaining that NC has had major

Page 17 Printed on 3/24/24

rapid growth which makes this plan even more important. His presentation had information broken down by municipalities, which included fatalities by travel mode, total crashes, fatal crashes, and serious injury crashes. Mr. Murphy also explained the safety performance measures for the TAC members.

Director Conrad reported to the TAC members that the federal transportation legislation requires that State DOTs and MPOs adopt performance-based planning as a component of the metropolitan transportation planning process. He continued by stating that NCDOT has released the next round of safety targets for North Carolina and it is up to each MPO to either adopt these targets or devise their own targets. The proposed safety targets were published on the MPO's website and advertised for public comment.

Director Conrad called members' attention to Attachment 8 in their packets which was a draft resolution in support of the new safety targets for 2024 along with a copy of the proposed safety targets. With no other questions or comments heard, Mr. Dillon Brewer made a motion to adopt the Safety Targets as presented. Mrs. Meredith Bare Smith seconded that motion and the TAC members voted unanimously to approve.

2024 Draft Local Priority Methodology

CRMPO Director Conrad reported to the TAC members that NCDOT staff has indicated that Session Law 2012-84 requires the Department to develop a process for standardizing or approving MPO local input methodology. He went on to say that given recent changes in the way that points can be flexed between tiers, CRMPO staff will submit a draft of the Cabarrus-Rowan local input methodology to NCDOT for content review. After the content review Director Conrad stated, the NCDOT staff will grant conditional approval to the CRMPO's methodology subject to public input and CRMPO Board approval. Director Conrad called members' attention to Attachment #9 which was the local priority methodology and he reviewed it with the members.

Director Conrad asked for any questions or comments. With none heard, Mrs. Karen Alexander made a motion to release the 2024 Draft Local Priority Methodology for public comment. Mrs. Meredith Bare Smith seconded the motion and the TAC members voted unanimously to approve.

Functional Classification System Request

Director Conrad reported to the TAC members that functional classification is the process by which streets and highways are grouped into classes, or systems according to the character of service they are intended to provide. Director Conrad stated that as a general rule, highways fall into one of four broad categories: principal arterials, minor arterials, collector roads, and local roads and are based on whether the area is urban or rural. He explained that it has been determined by the City of Salisbury that the segment of Julian Road between US 601/Jake Alexander Blvd and I-85 at Exit 75 should be designated as a major collector in the federal functional classification system. He also reported on the need for reclassification and then called members' attention to Attachment #10 in their packets. The attachment was a draft resolution in support of the proposed functional classification system change and documentation for the proposed request.

Page 18 Printed on 3/24/24

After review and no questions or comments, Mr. Greg Edds made a motion to adopt the proposed Functional Classification System change to Julian Road. Mr. Steve Miller seconded that motion and the TAC members voted unanimously to approve.

Reports/CRMPO Business

1.Local Reports - NCDOT Division 9 & 10 – Mr. Pat Ivey, NCDOT Division 9 reported to the TAC members that Division 9 updates are included in their meeting packet. He called attention to projects U-5738, HE-0009, W-5709E, Y-5500IA, 48921, and SM-5709G. Mr. Ivey also reported to the TAC members that Little Sweep will be held April 13th - 27th and that the 2024 Transportation Summitt will be held on May 21st – 22nd 2024.

Mr. Brett Canipe, NCDOT Division 10 called TAC members' attention to a spreadsheet of Division 10 project updates as well. He reviewed the Rogers Lake Road project and the NC 3 widening project for the members.

- 2. CMAQ Program Update and Awards Director Phil Conrad reported to the members that the CRMPO submitted six eligible CMAQ projects and is waiting to see which ones were awarded funding later this month. He also stated that the CRMPO has been awarded approximately \$1.58 million annually in CMAQ funding.
- **3.** Special Study Update Director Conrad reported that the Town of China Grove is conducting a study on the 152 Corridor and that they are currently in the process of selecting a firm to do the work.
- 4. Pennies for Progress Union County Director Conrad reported to the TAC members that Union County has identified a critical intersection list. This list will be prioritized in the coming future. He stated he is providing this as information should the CRMPO membership be interested in doing the same. Information was included in their meeting packets.

5.FY 25 Draft UPWP – Director Conrad called members' attention to a *Draft* UPWP included in their meeting packet for review. Also included he stated, is the members' local match table. Director Conrad closed in stating this item will come back before them at a future meeting.

6. Bike and Ped Demonstration Planning Studies – Director Conrad directed members to page 82 in their packets. It was a list of three projects being considered for planning funds.

Informational Items

- → RIDER Transit and Salisbury Transit Ridership Information Phil called the TAC members' attention to the ridership information included in their packets.
- → NCDOT's Guide to Transportation Decision Making Director Conrad provided the members with a power point presentation provided by NCDOT.
- → TAC Member Orientation: Metropolitan Transportation Planning Director Conrad called members' attention to a copy of the Metropolitan Transportation Planning: Executive Seminar power point included in their packets for their information.

Page 19 Printed on 3/24/24

→ NC MPO Conference – April 17-19, 2024

Next Meeting: February 28. 2024

Adjournment

With no other business to bring before the TAC, Mrs. Meredith Bare Smith made a motion that the meeting by adjourned. Mrs. Karen Alexander seconded the motion and the meeting was adjourned.

Page 20 Printed on 3/24/24

RESOLUTION ADOPTING MODIFICATION #3 TO THE CABARRUS-ROWAN METROPOLITAN TRANSPORTATION IMPROVEMENT PROGRAM FOR FY 2024-2033

WHEREAS, the Metropolitan Transportation Improvement Program (MTIP) is a staged multiple year listing of all federally funded transportation projects scheduled for implementation within the Cabarrus-Rowan Urban Area which have been selected from a priority list of projects; and

WHEREAS, the document provides the mechanism for official endorsement of the program of projects by the Transportation Advisory Committee (TAC); and

WHEREAS, the Transportation Advisory Committee has reviewed the current FY 2024-2033 Transportation Improvement Program, dated October 1, 2023, and found the need to modify it;

WHEREAS, the following attached modification has been proposed.

WHEREAS, Projects listed in the MTIP are also included in the State TIP (STIP) and balanced against anticipated revenues as identified in the STIP; and

WHEREAS, the Metropolitan Transportation Plan has a planning horizon year of 2050, and meets all the requirements in 23 CFR 450; and

WHEREAS, the Transportation Advisory Committee has found that the Transportation Improvement Program conforms to the purpose of the North Carolina State Implementation Plan (or interim emissions tests in areas where no SIP is approved or found adequate) for maintaining the National Ambient Air Quality Standards in accordance with 40 CFR 51 & 93; and

WHEREAS, the Transportation Advisory Committee has determined that the proposed modification is exempt from the requirements for determining air quality conformity in accordance with 40 CFR 93.127.

NOW THEREFORE, be it resolved by the Cabarrus-Rowan Urban Area Transportation Advisory Committee that the FY 2024-2033 Metropolitan Transportation Improvement Program dated October 1, 2023, for the Cabarrus Rowan Urban Area Metropolitan Planning Organization be modified as listed above on this the 27th day of March, 2024.

I, <u>Brittany Barnhardt</u>, Transportation Advisory Committee Chair, do hereby certify that the above is a true and correct copy of the excerpt from the minutes of a meeting of the Cabarrus-Rowan Transportation Advisory Committee, duly held on the <u>27th</u> day of <u>March</u> 2024.

Brittany Barnhardt, Chair Transportation Advisory Committee

Page 21 Printed on 3/24/24

REVISIONS TO THE 2024-2033 STIP HIGHWAY PROGRAM

	CABARRUS-ROWAN URBAN AREA METROPOLITAN PLANNING ORGANIZATION					
		STIP MODIFICATIONS				
HL-0049 ROWAN PROJ.CATEGORY DIVISION	- CABARRUS-ROWAN URBAN AREA METROPOLITAN PLANNING ORGANIZATIO	BRENNER AVENUE, US 70 / US 601 (JAKE ALEXANDER NBOULEVARD) TO MILFORD HILLS ROAD IN SALISBURY. CONSTRUCT MEDIAN; CONSTRUCT ROUNDABOUT AT MILFORD HILLS ROAD. TO ALLOW ADDITIONAL TIME FOR PLANNING AND DESIGN, DELAY RIGHT-OF-WAY FROM FY 24 TO FY 25 AND CONSTRUCTION FROM FY 24 TO FY 25.	RIGHT-OF-WAY CONSTRUCTION	FY 2025 - FY 2025 - FY 2025 - FY 2025 -	\$11,000 \$3,000 \$633,000 \$158,000 \$805,000	(L)
P-5726 ROWAN PROJ.CATEGORY REGIONAL	- CABARRUS-ROWAN URBAN AREA METROPOLITAN PLANNING ORGANIZATIO	NORFOLK SOUTHERN RAILROAD, NS MAINLINE IN NROWAN COUNTY. CONSTRUCT TRACK IMPROVEMENTS, SECOND PLATFORM, PEDESTRIAN UNDERPASS, SITEWORK, RETAINING WALL AND SIGNAL EQUIPMENT. TO ALLOW ADDITIONAL TIME FOR PLANNING AND DESIGN, DELAY CONSTRUCTION FROM FY 25 TO FY 26.	CONSTRUCTION	FY 2026 - FY 2026 - FY 2027 - FY 2027 - FY 2028 - FY 2028 -	\$550,000 \$2,398,000	(T) (L) (T) (L) (T) (L)
P-5726B ROWAN PROJ.CATEGORY REGIONAL	- CABARRUS-ROWAN URBAN AREA METROPOLITAN PLANNING ORGANIZATIO	NORFOLK SOUTHERN, SALISBURY NORFOLK NSOUTHERN CROSSOVER RELOCATION. <u>TO ALLOW ADDITIONAL TIME FOR PLANNING AND</u> <u>DESIGN, DELAY CONSTRUCTION FROM FY 24 TO FY 25</u> .	CONSTRUCTION	FY 2025 - FY 2026 -	\$2,090,000 \$1,910,000 \$4,000,000	(T) (T)

\$18,307,000

REVISIONS TO THE 2024-2033 STIP HIGHWAY PROGRAM

STATEWIDE PROJECT

STIP MODIFICATIONS

* M-0563E	- STATEWIDE PROJECT	STATEWIDE, RESILIENCE PROGRAM REPORTING,	ENGINEERING	FY 2024 -	\$850,000	(PROTCT)
STATEWIDE		MANAGEMENT AND SUPPORT		FY 2025 -	\$850,000	(PROTCT)
PROJ.CATEGORY		ADD PRELIMINARY ENGINEERING IN FY 25 AND FY 26	<u>}</u>	FY 2026	\$850,000	(PROTCT)
STATEWIDE		NOT PREVIOUSLY PROGRAMMED.			\$2,550,000	

* R-5966 - STATEWIDE PROJECT VARIOUS, FEDERAL TRIBAL TRANSPORTATION CONSTRUCTION FY 2024 - \$10,463,000 (FTTP) PROGRAM (FTTP). ROAD AND BRIDGE FY 2025 - \$5,598,000 (FTTP) STATEWIDE IMPROVEMENTS TO BE CONSTRUCTED **PROJ.CATEGORY** FY 2026 - \$1,309,000 (FTTP) ON TRANSPORTATION FACILITIES THAT FY 2027 - \$937,000 (FTTP) **EXEMPT** ARE OWNED BY THE FEDERAL

GOVERNMENT THAT PROVIDE ACCESS

TO TRIBAL LANDS.

UPDATE FUNDING IN FY 24, FY 25, FY 26, AND FY 27 AT THE REQUEST OF THE FEDERAL HIGHWAY ADMINISTRATION. COST INCREASE EXCEEDING \$2 **MILLION AND 25% THRESHOLDS.**

\$6,000,000

REVISIONS TO THE 2024-2033 STIP HIGHWAY PROGRAM

CARARRIIS-ROWANTIRE	BAN AREA METROPOLITAN PI	ANNING ORGANIZATION
CADAINIOS-NOWAIN OIL)AN ANLA WILHNOEDLITAN EL	AININING CHUCAINIZATION

	STIP ADDITIONS				
* HL-0123 CABARRUS	- CABARRUS-ROWAN URBAN AREA CONCORD, UPGRADE SOFTWARE FOR CONCORD METROPOLITAN PLANNING ORGANIZATIONCITYWIDE SIGNAL SYSTEM.	ENGINEERING	FY 2024 - FY 2024 -		(CRPDA) (L)
PROJ.CATEGORY EXEMPT	ADD PROJECT AT THE REQUEST OF THE MPO.	CONSTRUCTION	FY 2025 - FY 2025	. ,	(CRPDA) (L)
				φ1,300,000	
	STIP MODIFICATIONS				
* BO-2409 DAVIDSON DAVIE FORSYTH ROWAN STOKES	 CABARRUS-ROWAN URBAN AREA VARIOUS, DIVISION 9 PROGRAM TO UPGRADE METROPOLITAN PLANNING ORGANIZATIONNTERSECTIONS TO COMPLY WITH THE AMERICANS HIGH POINT URBAN AREA METROPOLITAN WITH DISABILITIES ACT (ADA) USING PLANNING ORGANIZATION TRANSPORTATION ALTERNATIVES (TA) FUNDS. WINSTON-SALEM URBAN AREA METROPOLITAN PLANNING ORGANIZATION NOT PREVIOUSLY PROGRAMMED. 	ENGINEERING RIGHT-OF-WAY	FY 2024 - FY 2025 - FY 2026 - FY 2027 - FY 2028 - FY 2024 -	\$100,000 \$100,000 \$100,000 \$100,000	(TALT5) (TA) (TA) (TA) (TA) (TALT5)
PROJ.CATEGORY DIVISION	- NORTHWEST PIEDMONT RURAL PLANNING ORGANIZATION		FY 2025 - FY 2026 - FY 2027 - FY 2028 -	\$50,000	(TA) (TA) (TA) (TA)
		UTILITIES	FY 2024 - FY 2025 - FY 2026 - FY 2027 - FY 2028 -	\$50,000 \$50,000 \$50,000	(TALT5) (TA) (TA) (TA) (TA)
		CONSTRUCTION	FY 2024 - FY 2025 - FY 2026 - FY 2027 - FY 2028 -	\$1,000,000 \$1,000,000 \$1,000,000	(TALT5) (TA) (TA) (TA) (TA)

REVISIONS TO THE 2024-2033 STIP HIGHWAY PROGRAM

CABARRUS-ROWAN URBAN AREA METROPOLITAN PLANNING ORGANIZATION

	STIP MODIFICATIONS				
* BO-2410 ANSON CABARRUS MECKLENBURG STANLY	 CABARRUS-ROWAN URBAN AREA VARIOUS, DIVISION 10 PROGRAM TO UPGRADE METROPOLITAN PLANNING ORGANIZATIONNTERSECTIONS TO COMPLY WITH THE AMERICANS CHARLOTTE REGIONAL TRANSPORTATIONWITH DISABILITIES ACT (ADA) USING PLANNING ORGANIZATION TRANSPORTATION ALTERNATIVES (TA) FUNDS. BOCKY RIVER RUBAL PLANNING ADD RIGHT-OF-WAY AND UTILITIES IN FY 24 - FY 28 		FY 2024 - FY 2025 - FY 2026 - FY 2027 - FY 2028 -	\$100,000 \$100,000 \$100,000 \$100,000 \$100,000	(TA) (TA) (TA)
UNION PROJ.CATEGORY DIVISION	ORGANIZATION NOT PREVIOUSLY PROGRAMMED.	RIGHT-OF-WAY	FY 2024 - FY 2025 - FY 2026 - FY 2027 - FY 2028 -	\$50,000 \$50,000 \$50,000 \$50,000 \$50,000	(TA) (TA) (TA)
		UTILITIES	FY 2024 - FY 2025 - FY 2026 - FY 2027 - FY 2028 -	\$50,000 \$50,000 \$50,000 \$50,000 \$50,000	(TA) (TA) (TA)
		CONSTRUCTION	FY 2024 - FY 2025 - FY 2026 - FY 2027 - FY 2028 -	\$1,000,000 \$1,000,000 \$1,000,000 \$1,000,000	(TALT5) (TA) (TA)
* C-5603F CABARRUS PROJ.CATEGORY EXEMPT	- CABARRUS-ROWAN URBAN AREA SR 1643 (BETHPAGE ROAD), SR 1008 (SOUTH MAIN METROPOLITAN PLANNING ORGANIZATIONSTREET) TO LEONARD AVENUE AND FROM WESTGREEN DRIVE TO KLONDALE AVENUE IN KANNAPOLIS. CONSTRUCT SIDEWALKS. TO ALLOW ADDITIONAL TIME FOR PLANNING AND DESIGN, DELAY RIGHT-OF-WAY FROM FY 23 TO FY THIS ACTION ADDS RIGHT-OF-WAY TO THE FEDERALLY APPROVED STIP.	RIGHT-OF-WAY CONSTRUCTION 24.	FY 2024 - FY 2024 - FY 2025 - FY 2025 -	\$94,000 \$23,000 \$1,892,000	(L)

REVISIONS TO THE 2024-2033 STIP HIGHWAY PROGRAM

CABARRUS-ROWAN URBAN AREA METROPOLITAN PLANNING ORGANIZATION

		STIP MODIFICATIONS				
* EB-5844 CABARRUS PROJ.CATEGORY DIVISION	METROPOLITAN PLANNING ORGANIZATION	KANNAPOLIS, LITTLE TEXAS ROAD, LANE STREET TO DALE EARNHARDT BOULEVARD. CONSTRUCT SIDEWALK AND CURB AND GUTTER. TO ALLOW ADDITIONAL TIME FOR PLANNING AND DESIGN, DELAY CONSTRUCTION FROM FY 24 TO FY 25. COST INCREASE EXCEEDING \$2 MILLION AND 25% THRESHOLDS.	RIGHT-OF-WAY CONSTRUCTION	FY 2025	\$320,000 \$80,000 \$131,000 \$3,789,000 \$980,000 \$5,300,000	(L) (CMAQ) (TAANY)
HS-2010H CABARRUS PROJ.CATEGORY STATEWIDE	METROPOLITAN PLANNING ORGANIZATION I	NC 49, SR 1155 (ZION CHURCH ROAD) INTERSECTION NEAR CONCORD. INSTALL REDUCED CONFLICT INTERSECTION WITH SIGNALIZED BULBOUTS. TO ALLOW ADDITIONAL TIME FOR PLANNING AND DESIGN, DELAY CONSTRUCTION FROM FY 25 TO FY 26.	RIGHT-OF-WAY UTILITIES CONSTRUCTION		\$70,000	(HSIP) (HSIP) (HSIP) (HSIP)
P-5719C ALAMANCE CABARRUS DAVIDSON DURHAM GUILFORD MECKLENBURG ORANGE ROWAN WAKE PROJ.CATEGORY REGIONAL	METROPOLITAN PLANNING ORGANIZATION - CABARRUS-ROWAN URBAN AREA METROPOLITAN PLANNING ORGANIZATION	TO ALLOW ADDITIONAL TIME FOR PLANNING AND DESIGN, DELAY CONSTRUCTION FROM FY 24 TO FY 26.	CONSTRUCTION	FY 2026 - \$15 FY 2026 - \$2 FY 2027 - \$2 \$2	27,820,000	(T)

Cabarrus-Rowan MPO Prioritization 7.0 STIP/MTIP Project Solicitation and Ranking Process

Introduction: The NCDOT and the North Carolina General Assembly are requiring that all metropolitan and rural planning organizations develop a project solicitation and ranking process to evaluate all eligible project categories (highway, non-motorized, public transportation, aviation, rail, and ferry). The following process has been approved by the NCDOT to ensure compliance with the legislative intent of this new requirement as stated in Session Law 2012-84.

Applicability: This process would apply to all projects ranked by the MPO in Cabarrus and Rowan counties that are eligible for "regional" and "division" tier funding, as defined in the 2013 Strategic Highway Investments (STI) legislation. Statewide tier eligible projects would be evaluated quantitatively by NCDOT prior to this process. Should those statewide projects not receive statewide tier funds, they would be eligible for regional and division tier evaluation by NCDOT and the MPO local MTIP evaluation process.

Schedule

Project Solicitation: The MPO will solicit candidate projects for a minimum of 28 days beginning in February 2023. Those candidate projects will be presented to the TAC at the May 24, 2023 meeting, where the TAC endorsed the project list for submittal and evaluation by NCDOT. In the event that the number of new projects exceeded the maximum acceptable to NCDOT, the TAC would endorse projects based on technical review by the TCC, Division 9 and 10 staff recommendations. MPO staff will subsequently submit the MPO's endorsed projects into NCDOT's SPOT On!ine tool (web-based system) for project evaluation and quantitative scoring.

Project Ranking: The TCC and TAC will evaluate the full list of new and previously-scored projects for the two counties between May 2024 and December 2024, with local points assigned and submitted to the SPOT office by the December 31, 2024 deadline.

Schedule Summary:

February 2023 to May 2023 – Public solicitation of new candidate projects
July 2023 to October 2023 – Submit candidate projects to NCDOT for evaluation
November 2023 to April 2024 – TCC and TAC receive public comments and review data and

May 2024 to June 2024 – Review of SPOT evaluation results of proposed regional and division tier projects

June 26, 2024 MPO meeting – Allocate local points to regional and division tier projects and develop NCDOT project submittal list / post results to CRMPO website for public comments August 28, 2024 - review public comments and endorse final regional and division tier project's list for submittal to NCDOT

August 30, 2024 - Submit SPOT projects and publish information on CRMPO website

Page 27 Printed on 3/24/24

Public Input Process

Project Solicitation: The MPO will announce a 28-day new project solicitation period to all member governments and interested persons. The MPO will publicize the project solicitation on the MPO's website. Any new project will be presented to the TCC and TAC for their approval prior to submission to NCDOT's Strategic Prioritization Office for Transportation (SPOT) for technical evaluation and scoring.

Project Ranking: The MPO will present the recommended local point assignments to the TCC at their June 2024 and September 2024 meeting(s). Upon the approval of the TAC, the MPO will release the recommended projects, point assignments, and a narrative of how the points are assigned for a 28-day public comment period. The 28-day period will be advertised on the MPO website and in newspapers of general circulation in Cabarrus and Rowan counties as well as the County Planning Offices in Salisbury and Concord. The results of the public input will be presented to the TCC and TAC at the August 2024 meeting. At that time the TAC will be asked to approve a project list and final point assignment, which will be published on the MPO website (www.crmpo.org).

Local Input Point Flexing: The MPO has the option to apply the Local Input Point Flexing Policy, which means that up to 500 Local Input Points can be transferred from one category to the other. The MPO will provide written documentation to the SPOT Office prior to assigning Regional Tier Local Input Points. The MPO may elect not to exercise this flexibility depending upon the volume of eligible candidate projects.

Ranking Process

Highway Projects: All highway projects both division tier and regional tier will be scored using the following local criteria. The NCDOT has determined that MPO input will be weighted at 15 percent of the total score for regional tier projects and 25 percent of the total score for division tier projects. The NCDOT Division Engineer's will be afforded the same level of influence through their project point assignment for regional tier and division tier eligible projects.

The total maximum qualitative highway project score would be 50 points. Because the congestion score and safety score will be generated quantitatively by NCDOT, these scores will fluctuate with each version of SPOT's quantitative formula. Under SPOT version 5.0, the highest congestion score was an 92.77, weighted to a score of 28 in the local methodology. The highest safety score was an 59.36, weighted to a score of 9. Therefore, the maximum theoretical score for a highway project would be 77.3 under this scenario.

- 1. **Element of the Metropolitan TIP** The project must be in the CR MPO Metropolitan Transportation Improvement Program (MTIP). (If project is fully funded =10 points; Partially funded = 7 points; Unfunded = 5 points)
- 2. **Element of the Comprehensive Transportation Plan** The project must be in the CR MPO Comprehensive Transportation Plan. (Yes=5 points; No=0 points)
- 3. Element of an Economic or Land Development Plan The project must be in a locally adopted economic or land development plan. (Yes=5 points; No=0 points)

Page 28 Printed on 3/24/24

- 4. **Element of the 2050 Metropolitan Transportation Plan** The project must be in the fiscally constrained CR MPO 2050 Metropolitan Transportation Plan. (Yes=10 points; No=0 points)
- Congestion Score This item refers to the Volume to Capacity (V/C) ratio for road projects using a score from the SPOT database. This numerical score will be multiplied by 30 percent to produce the final congestion score. This score will come from the SPOT database.
- 6. Safety Score For safety, the numerical crash score is determined by the NCDOT Mobility and Safety Division. The score is based on the crash density, crash severity, and critical crash rate long the roadway where the project is located. A higher score (up to 100) are considered to have poorer highway safety performance. This numerical score will be multiplied by 15 percent to produce the final safety score. This score will come from the SPOT database.
- 7. **Promotes Interstate or Intrastate Connections** Points are awarded for this item if the project provides connections or enhancements to the interstate or intrastate highway system. (Yes=10 points; No=0 points)
- 8. Has Minimal Impacts on the Natural or Built Environment Points are awarded if the road project is on a recognized alignment where there is minimal right-of-way impact. This criteria is a qualitative assessment by local staff and will not include a statistical evaluation of disturbed acres. (Yes=5 points; No=0 points)
- 9. Has Minimal Impacts on the Human Environment Points are awarded if the road project is on a recognized alignment where there is minimal right-of-way impact to residential properties, particularly minority or low income residents. This criteria is a qualitative assessment by local staff and will not include a statistical evaluation of displaced residents. (Yes=5 points; No=0 points)

Bicycle and Pedestrian Projects: All bicycle and pedestrian projects will be scored using the following local criteria. All data for each criteria will be locally generated for each prospective bicycle and pedestrian project. The total maximum qualitative bicycle and pedestrian project score would be 100 points. Under the previous SPOT submittal process, the maximum local score for a bicycle project was 66 and the maximum local score for a pedestrian project was 76.

BICYC	CLE AND P	EDESTRIAN P	RIORITIZATION CRITERIA
Criteria	Points Allowed	Points Awarded	Notes
1. % of ROW, easements, and or real property owned	25	1 point per 10%	Amount of publicly owned land easements, and/or real property for the proposed project improvement. Additional 15 points if 100 percent of ROW, easement, and/or real property are owned publicly.
2. Amount of local funding available as	10	5 pts for up to 20%; 10	The amount of local funding available for the project.

Page 29 Printed on 3/24/24

a percentage of the total project costs		pts greater than 20%	
3. Access to School, Park, Transit stop, or Library	15	Yes/No	Project improvement is within ½ mile of a school, park, transit stop, or library.
4. Access to population density	10	Relative rank	The persons per square mile within ½ mile of the project improvement.
5. Network, which could include sidewalk, greenway, transit route, or trail, existing to support improvement	10	1 point per access point	The number of road and non-road physical access points per mile to the project improvement. (Driveways are not included).
6. Mix of residential and employment uses for potential to provide non-auto work trip and related travel	10	5 points for planned;10 points for existing	Does the project improvement connect residential development with shopping or employment center?
7. Included on a local greenway, pedestrian or other Plan	10	Yes/No	Identified in a planning document with local government approval.
8. Project design	10	Yes/No	Has there been a preliminary plan or design completed on the project improvement?
Total	100		

Aviation Projects: All aviation projects will be scored using the following local criteria. All data for each criteria will be locally generated for each prospective aviation project, although items 1, 4, 5, and 6 will require information from external sources to the MPO and local membership. The total maximum qualitative aviation project score would be 40 points. Under the previous SPOT submittal process, the maximum local score for an aviation project was 26.

- 1. Element of Statewide System Plan Must be identified and approved by NcDOA in the STIP projects. -Yes-5 No-0
- 2. Airport must have an approved Master Plan and approved ultimate ALP and project must be element of Master Plan-Yes- 5 No- 0
- 3. Element of Governing Authority CIP plan-Project must be part of an approved Capital Improvement Plan-Yes- 5, No- 0

Page 30 Printed on 3/24/24

- 4. Airport FAA Classification- or General Aviation Airport Group- Commercial Service-10, General Aviation Airports by Category. National-7, Regional-5, Local-3, Basic-1.
- 5. Congestion-Number of Airport operations -250,00+ -10, 100,000-250,000 5, 50,000-100,000 3, Less than 50,000 1
- 6. Safety Related Projects- Is project a safety related project in accordance with FAA guidance? Yes-5, No-0. If all safety related projects are complete then project receives 5 points.

Public Transit Capital Projects: All public transit capital projects will be scored using the following local criteria. All data for each criteria will be locally generated for each prospective transit capital project. The total maximum qualitative public transit capital project score would be 45 points. Under the previous SPOT submittal process, the maximum local score for a transit project was 30.

- 1. Element of a current Planning Document. -5 points in STIP, 5 points in TDP/Other
- 2. Access to employment. Yes- 5 No- 0
- 3. Factor in improving safety or security. 5 points for safety, 5 points for security
- 4. Intermodal Connectivity. 5 points for (3) or more modes, 3 points for (2) or more modes.
- 5. Local Funding Availability. 5 points for 50+ percent funding, 3 points for 20 to 50 percent funding, 1 point for less than 20 percent.
- 6. Access to Bike/Ped projects. 1 point per connection for a max of 5 pts.
- 7. Preservation of existing level of service. Yes -5 No-0

Rail Projects: All rail projects will be scored using the following local criteria. The total maximum rail project score would be 70 points. Under the previous SPOT submittal process, the maximum local score for a rail project was 49.

- Element of Statewide or Local System Plan Must be identified and approved by NCDOT Rail as a potential STIP project. Yes-15 No-0
- 2. Project addresses an identified facility safety issue. This quantitative score will come from the SPOT database and be multiplied by 15 percent to produce the final safety index score.
- 3. Project expands facility capacity. This quantitative score will come from the SPOT database and be multiplied by 30 percent to produce the final capacity index score.

Page 31 Printed on 3/24/24

4. Local support of the project as demonstrated thru an adopted resolution by a local governing Board. Yes-10 No-0

Use of Public Input and Comments in Final Rankings: The TCC and TAC will review all input received through the public input process to confirm the individual candidate project descriptions and details. (All TCC and TAC meetings are open to the public and advertised with the local media and on the MPO website.) The TCC and TAC may choose to remove or modify projects before ultimately approving the point assignments, but no projects can be modified or added after the NCDOT deadline for submitting candidate projects for evaluation through the SPOT process.

Final Ranking and Local Points Assignment: All eligible projects by tier (Regional or Division) could receive some variation of points with the maximum being 100 points per project. NCDOT has indicated that the Cabarrus-Rowan MPO will receive 1800 points to distribute for Regional tier eligible projects and 1800 points to distribute for Division tier eligible projects. The intent of the MPO is to award the maximum number of points (100) within each category (division and regional) to the top 18 highway projects. If the MPO elects to award points to projects outside the quantitative rank order and/or to non-highway projects, a justification for this adjustment will be shared with the public and interested stakeholders during the public comment period and on the MPO's website (www.crmpo.org). As an example, some consideration may be given to competitive rank within the division (9 or 10) and funding region (D and E) by mode. Project point assignment or adjustment to non-highway mode projects based on this logic will be properly documented in the published narrative.

Page 32 Printed on 3/24/24

From: Wert, Brian M

To: <u>pconrad@rlcassoc.com</u>

Subject: RE: [External] RE: RE: RE: FW: RE: P6 Local Input Point Resources

Date: Wednesday, February 28, 2024 12:27:07 PM

Attachments: image001.png

image002.png image003.png image004.png

Phil,

Wanted to let your know that your methodology has been approved. Please send us a final PDF by May 1.

Brian M. Wert, PE

SPOT Office SPOT Manager North Carolina Department of Transportation

919 707 4657 office (Webex)

336 317 2157 cell

1 S. Wilmington St. (Delivery)
P2 Ground Level – Art Museum Annex
Raleigh, North Carolina 27699-1534

1534 Mail Service Center (Mail) Raleigh, North Carolina 27699-1534



Email correspondence to and from this address is subject to the North Carolina Public Records Law and may be disclosed to third parties.

From: Phil Conrad <pconrad@rlcassoc.com> **Sent:** Wednesday, February 14, 2024 4:51 PM **To:** Wert, Brian M <bmwert@ncdot.gov>

Subject: [External] RE: RE: RE: FW: RE: P6 Local Input Point Resources

CAUTION: External email. Do not click links or open attachments unless verified. Report suspicious emails with the Report Message button located on your Outlook menu bar on the Home tab.

Ok. I was hoping to take something back to my Board in March for an approval. Just trying to line up agenda items.

Page 33 Printed on 3/24/24

Thank you,

Phil

From: Wert, Brian M [mailto:bmwert@ncdot.gov]
Sent: Wednesday, February 14, 2024 3:51 PM

To: pconrad@rlcassoc.com

Subject: RE: RE: RE: FW: RE: P6 Local Input Point Resources

Phil,

I have reviewed your methodology and I have no comments for you. It appears to be an update of the approved P6 methodology with dates and other factual items updated accordingly.

We have not yet approved the methodology. I'm working with the committee on the precise logistics of that. We have discussed the SPOT Office approving methodologies that are mostly unchanged and the larger group only reviewing the methodologies that change significantly. As soon as that is finalized then we will have a handful or more that will get approved right away. I expect yours to be one of those.

Do you have a specific date that you need something more definitive?

Brian M. Wert, PESPOT Office
SPOT Manager
North Carolina Department of Transportation

919 707 4657 office (Webex) 336 317 2157 cell

1 S. Wilmington St. (Delivery)
P2 Ground Level – Art Museum Annex
Raleigh, North Carolina 27699-1534

1534 Mail Service Center (Mail) Raleigh, North Carolina 27699-1534



Email correspondence to and from this address is subject to the North Carolina Public Records Law and may be disclosed to third parties.

Page 34 Printed on 3/24/24

II-A Data and Planning Support

This section covers data and processes used to support transportation planning related to transportation infrastructure.

Programmed Amount: \$77566 17% of staff budget

II-A-1 Networks and Support Systems Total: \$ 9500

- The Cabarrus-Rowan MPO will create and maintain spatial data for the MPO planning area.
- Provide the public and MPO members with traffic count data from the NCDOT traffic count program.
- The Cabarrus-Rowan MPO will update GIS data for fixed routes, deviated fixed routes, service areas, and ridership for transit providers in the region.
- Maintain a GIS inventory of existing data from local, state, and federal partners related to bicycle and pedestrian transportation facilities. Continue to update sidewalk, greenways and bicycle facility data based on data available from local partners.
- Develop online mapping for displaying 2050 MTP, socioeconomic data, and other NCDOT-generated GIS layers.

II-A-2 Travelers and Behavior Total: \$15750

- The Cabarrus-Rowan MPO will maintain an inventory of building permit data to generate a base year update and report land use changes by Transportation Analysis Zone on an annual basis.
- · CRMPO staff will update the major employer data (part of InfoUSA database) that was recently used in the Metrolina Regional Model.

II-A-3 Transportation Modeling Total: \$ 52316

• CRMPO will provide the CR MPO portion of the Model Custodian staff-generated expenses for the Metrolina Regional Travel Model Maintenance.

II-B Planning Process

Tasks within this category are related to the development of the MPO Metropolitan Transportation Plan and Comprehensive Transportation Plan. Federal regulations require each MPO to have a fiscally-constrained long range transportation plan looking out at least 20 years. The plan must be updated every four years. The MPO also participates in the development of the Comprehensive Transportation Plan. The plan is developed jointly with NCDOT and reflects the vision and long term needs of the transportation system. In addition, the MPO is responsible for a number of ongoing long-range planning activities such as corridor studies, congestion management monitoring and air quality planning.

Programmed Amount: \$95500 19% of staff budget (excludes Special Studies)

II-B-1 Targeted Planning Total: \$40800

- Participate in IIJ Act related trainings and workshops
- Begin work on the 2055 MTP Update including the financial plan, highway networks, congestion management strategies, air quality and conformity
 planning and documentation.
- Forecast of travel patterns using the Metrolina Regional Model

II-B-2 Regional Planning Total: \$54700

- Support the next CTP Update including assembling the Steering Committee and setting up a process for public and stakeholder input
- Review MTP items that are the responsibility of the MPO staff; begin implementation as appropriate.
- Work with transit providers in the region to implement Section 5307 formula distribution; assist providers with any changes in federal or state funding programs and five-year CTSPs as needed.
- Coordinate with private freight carriers in the region to identify major freight needs in the region including key corridors, bottlenecks, truck parking issues and potential projects where NCDOT/CRMPO can facilitate cooperation; incorporate their plans into the MTP
- Mapping in support of TIP, Merger, Long Range Planning, Prioritization, and any background material for the Board, Committees, workgroups, and the public.
- Address Safe and Accountable Transportation Options thru Mobility Plans that improve the safety of bicyclists and pedestrians for the municipalities as a proxy for the whole planning area

II-B-3 Special Studies: \$ 0:

III-A Unified Planning Work Program

The single task within this category relates to the preparation and monitoring of the MPO Unified Planning Work Program, and preparation of quarterly reports, the annual report, and requests for reimbursement.

Programmed Amount: \$12000 3% of staff budget

III-A-1 Planning Work Program Total: \$ 5000

- The Cabarrus-Rowan MPO will develop a Planning Work Program (PWP) with the guidance of the Technical Coordinating Committee (TCC) and MPO Board; Present the UPWP for approval to the Transportation Advisory Committee.
- Develop the FY 2025 FY 2030 Planning Work Program Calendar
- . Prepare quarterly reports, the annual report, and requests for reimbursement

III-A-2 Metrics and Performance Measures Total: \$ 7000

• Provide the release of statewide performance measures to the TCC and TAC and amend the 2050 MTP as needed to reflect those performance measures. Begin work on the Green House Gas (GHG) performance measures as needed.

III-B Transportation Improvement Program

This category relates directly to the identification and prioritization of transportation improvement projects within the MPO area on an on-going basis, coordination of the MTIP with the STIP and SPOT processes, the development of the MTIP, and processing of MTIP amendments.

Programmed Amount: \$19500 4% of staff budget

III-B-1 Prioritization Total: \$12000

- Maintenance of a prioritized needs list or SPOT Prioritization list of potential STIP projects.
- Work with subcommittee to update and improve local prioritization process for SPOT and STP-DA/TAP/CRP projects.
- Data, Maps and Resolutions for STIP Project Recommendations as needed.
- · Attendance of any STIP- or SPOT-related meetings.
- Gathering and entry of data required for SPOT ranking of projects.
- Field questions from TIP Unit on projects questions and funding requests about locally administered projects.

III-B-2 Metropolitan TIP Total: \$ 5000

- Work cooperatively with NCDOT and other partner agencies to review Draft and final STIP and review and adopt the corresponding metropolitan area TIP.
- Review and refine schedules and descriptions for TIP projects in the Draft TIP.
- Coordinate meaningful public involvement in the TIP process and in review of the TIP.
- · Process a multitude of MTIP amendments from the monthly Board of Transportation agenda.

III-B-3 Merger/Project Development Total: \$ 2500

- Review design issues for TIP Projects and provide comments to appropriate agencies.
- Participate in the environmental study process for TIP projects including the new Express Design process, and provide MPO representation to the NEPA/401 Merger Teams.
- Provide additional information related to purpose and need statements as requested.

III-C. Civil Rights Compliance (Title VI) and Other Regulatory Requirements

Tasks within this category relate to the goal of integrating public involvement and context sensitivity into every aspect of the MPO

Programmed Amount: \$16250 4% of staff budget

III-C-1 Title VI Compliance Total: \$ 1250

- Conduct ongoing analysis of all MPO planning activities for compliance with Title VI of the Civil Rights Act of 1964; 49 CFR part 21.
- Implementation of Title VI documentation and policies

III-C-2 Environmental Justice Total: \$ 5000

• Analysis and outreach to insure that transportation plans and projects comply with Environmental Justice policies.

III-C-3 Public Involvement Total: \$ 10000

- Develop outreach efforts for effectively communicating with the community about transportation planning and projects.
- Increase public involvement through updates to the CRMPO website.
- Place advertisements in media outlets as required by Public Participage 19 an.

- Respond to interview and data requests from the media & public.
- Ensure compliance with North Carolina general statutes regarding open meetings and public records.

III-D. Statewide and Extra-Regional Planning

Tasks within this category relate to the unique role that the MPO plays within our region and illustrate the broad impacts of transportation on the built and natural environment, and includes working to understand and help craft planning policy and standards at the statewide level.

Programmed Amount: \$124929 27% of staff budget

III-D Statewide and Extra-Regional Planning Total: \$ 124929

- Coordinate with other regional, state and federal agencies involved in transportation planning activities; monitor federal and state legislation.
- Participate in the North Carolina Association of MPOs and attend ongoing statewide meetings to discuss transportation planning issues.
- Participate in and coordinate regional planning activities such as CRAFT, Metrolina Regional Model, Interagency, SICM, NCAMPO, etc.

III-E. Management and Operations

This category relates to the on-going administrative responsibilities related to the MPO, including support of both the Transportation Coordinating Committee and the MPO Board.

Programmed Amount: \$126030 27% of staff budget

III-E Management Ops, Program Support Admin Total: \$ 126030

- Provide direct support to the MPO Governing Board and Technical Coordinating Committee (TCC), including agenda preparation and circulation, preparation of minutes, and scheduling, notification, virtual arrangement as needed, venue setup and breakdown, and facilitation of both in-person and virtual meetings.
- Procure supplies related to transportation planning activities.
- Support staff training and development.
- Cover direct costs associated with MPO administration.

Page 37 Printed on 3/24/24

			Т	MPO Plar	ning	and Admir	n - PL104	Safe and	Accou	untable Tran	sportation											
					·			Options PL 10	04 set	aside (Progra	am Code Y410)		Transit Pla	anning - 530)3		S	ECTION 530)7		TIGER II	
FTA	TASK	TASK		Local	- 1	Federal	TOTAL	Local		Federal		Local	State	Federal	Fund	Local	State	FTA	5307	Local	Federal	TIGER
CODE	CODE	DESCRIPTION		20%		80%				100%	Total	(10%)	(10%)	(80%)	Total			80%	Total			
	II-A	Data and Planning Support	\$	15,513	\$	62,053	\$ 77,566					\$11,848	\$11,848	\$94,782	\$118,478							
44.22.00	II-A-1	Networks and Support Systems	\$	1,900	\$	7,600	\$ 9,500					\$11,848	\$11,848	\$94,782	\$118,478							
44.23.01	II-A-2	Travelers and Behavior	\$	3,150	\$	12,600	\$ 15,750															
44.23.02	II-A-3	Transportation Modeling	\$	10,463	\$	41,853	\$ 52,316															
	II-B	Planning Process	\$	17,320	\$	69,280	\$ 86,600	\$ -		\$8,900	\$ 8,900											
44.23.02	II-B-1	Targeted Planning	\$	8,160	\$	32,640	\$ 40,800															
44.23.01	II-B-2	Regional Planning	\$	9,160	\$	36,640	\$ 45,800															
		Safe and Accountable Transportation Options						\$ -	\$	8,900	\$ 8,900											
44.27.00	II-B-3	Special Studies																				
	III-A	Planning Work Program	\$	2,400		9,600																
44.21.00		Planning Work Program	\$	1,000		4,000	\$ 5,000															4
44.24.00	III-A-2	Metrics and Performance Measures	\$	1,400	\$	5,600	\$ 7,000															
		Transp. Improvement Plan	\$	3,900			\$ 19,500															
44.25.00		Prioritization	\$	2,400	_	9,600	\$ 12,000															
44.25.00		Metropolitan TIP	\$	1,000	_	4,000	\$ 5,000															
44.25.00	III-B-3	Merger/Project Development	\$	500	\$	2,000	\$ 2,500															
		Cvl Rgts. Cmp./Otr .Reg. Reqs.	\$	3,250			\$ 16,250															
44.27.00		Title VI Compliance	\$	250		1,000	\$ 1,250															
44.27.00		Environmental Justice	\$	1,000	\$	4,000	\$ 5,000															
44.27.00		Minority Business Enterprise Planning																				
44.27.00		Planning for the Elderly																				
44.27.00		Safety/Drug Control Planning																				
44.27.00		Public Involvement	\$	2,000	\$	8,000	\$ 10,000															
44.27.00	III-C-7	Private Sector Participation																				
		Statewide & Extra-Regional Planning	\$,			\$ 124,929															
44.27.00	III-D-1	Statewide & Extra-Regional Planning	\$	24,986	\$	99,943	\$ 124,929															
	III-E	Management Ops, Program Suppt Admin	\$		-	-	\$ 126,030															
44.27.00		Management Operations	\$	25,206	\$	100,824	\$ 126,030															4
44.27.00		Program Support Administration	\$	-	\$	-											<u> </u>					
		TOTALS	\$	92,575	\$	370,300	\$ 462,875	\$0		\$8,900	\$8,900	\$11,848	\$11,848	\$94,782	\$118,478	\$0	\$0	\$0	\$0	\$0	\$0	\$

Printed on 3/24/24

MPO	Cabarrus-Rowan
FTA Code	44.22.00
Task Code	II-A-1
Title	Network and Support Systems
Task Objective	Rider and Cabarrus County previously completed a Long Range Transit Plan to assess the type and level of transit services needed (locally and regionally) for all public transit in Cabarrus County over the next 20 years. CK Rider will entertain a new county-wide Long Range Public Transit Master Plan.
Tangible Product Expected	Quarterly and annual reporting information / statistics
Expected Completion Date of Products	Continuous
Previous Work	Rider System planning
Relationship	Transit Planning
Responsible Agency	LPA / PTD
SPR - Highway - NCDOT 20%	
SPR - Highway - F11WA 80%	
Section 104 (f) PL, Local 20%	1,900
Section 104 (f) PL, FHWA 80%	7,600
Section 5303 Local 10%	11,848
Section 5303 NCDOT 10%	11,848
Section 5303 FTA 80%	94,782
Section 5307 Transit - Local 10%	
Section 5307 Transit - NCDOT	
10%	
Section 5307 Transit - FTA 80%	
Additional Funds - Local 100%	

Self-Certification Checklist

- 1. Is the MPO properly designated by agreement between the Governor and 75% of the urbanized area, including the central city, and in accordance in procedures set forth in state and local law (if applicable)? [23 U.S.C. 134 (b); 49 U.S.C. 5303 (c); 23 CFR 450.306 (a)]
- 2. Does the policy board include elected officials, major modes of transportation providers and appropriate state officials? [23 U.S.C. 134 (b); 49 U.S.C. 5303 (c); 23 CF R 450.306 (i)]
- 3. Does the MPO boundary encompass the existing urbanized area and the contiguous area expected to become urbanized within the 20-yr forecast period? [23 U.S.C. 134 (c), 49 U.S.C. 5303 (d); 23 CFR 450.308 (a)]
- 4. Is there a currently adopted Unified Planning Work Program (UPWP)? 23 CFR 450.314
 - a. Is there an adopted prospectus
 - b. Are tasks and products clearly outlined
 - c. Is the UPWP consistent with the LRTP
 - d. Is the work identified in the UPWP completed in a timely fashion
- 5. Does the area have a valid transportation planning process?
 - 23 U.S.C. 134; 23 CFR 450
 - a. Is the transportation planning process continuous, cooperative and comprehensive
 - b. Is there a valid LRTP
 - c. Did the LRTP have at least a 20-year horizon at the time of adoption
 - d. Does it address the 8-planning factors
 - e. Does it cover all modes applicable to the area
 - f. Is it financially constrained
 - g. Does it include funding for the maintenance and operation of the system
 - h. Does it conform to the State Implementation Plan (SIP) (if applicable)
 - i. Is it updated/reevaluated in a timely fashion (at least every 4 or 5 years)
- 6. Is there a valid TIP? 23 CFR 450.324, 326, 328, 330, 332
 - a. Is it consistent with the LRTP
 - b. Is it fiscally constrained
 - c. Is it developed cooperatively with the state and local transit operators
 - d. Is it updated at least every 4-yrs and adopted by the MPO and the Governor
- 7. Does the area have a valid CMP? (TMA only) 23 CFR 450.320
 - a. Is it consistent with the LRTP
 - b. Was it used for the development of the TIP
 - c. Is it monitored and reevaluated to meet the needs of the area
- 8. Does the area have a process for including environmental mitigation discussions in the planning process?

a.	How	
b.	Why not	

- 9. Does the planning process meet the following requirements:
 - a. 23 U.S.C. 134, 49 U.S.C. 5303, and this subpart;
 - b. In nonattainment and maintenance areas, sections 174 and 176 (c) and (d) of the Clean Air Act, as amended (42 U.S.C. 7504, 7506 (c) and (d)) and 40 CFR part 93;
 - c. Title VI of the Civil Rights Act of 1964, as amended (42 U.S.C. 2000d-1) and 49 CFR part 21;

Page 40 Printed on 3/24/24

- d. 49 U.S.C. 5332, prohibiting discrimination on the basis of race, color, creed, national origin, sex, or age in employment or business opportunity;
- e. Section 1101(b) of the SAFETEA-LU (Pub. L. 109-59) and 49 CFR part 26 regarding the involvement of disadvantaged business enterprises in USDOT funded projects;
- f. 23 CFR part 230, regarding the implementation of an equal employment opportunity program on Federal and Federal-aid highway construction contracts;
- g. The provisions of the Americans with Disabilities Act of 1990 (42 U.S.C. 12101 et seq.) and 49 CFR parts 27, 37, and 38;
- h. The Older Americans Act, as amended (42 U.S.C. 6101), prohibiting discrimination on the basis of age in programs or activities receiving Federal financial assistance;
- i. Section 324 of title 23 U.S.C. regarding the prohibition of discrimination based on gender; and
- j. Section 504 of the Rehabilitation Act of 1973 (29 U.S.C. 794) and 49 CFR part 27 regarding discrimination against individuals with disabilities.
- k. All other applicable provisions of Federal law. (i.e. Executive Order 12898)
- 10. Does the area have an adopted PIP/Public Participation Plan? 23 CRR 450.316 (b)(1)
 - a. Did the public participate in the development of the PIP?
 - b. Was the PIP made available for public review for at least 45-days prior to adoption?
 - c. Is adequate notice provided for public meetings?
 - d. Are meetings held at convenient times and at accessible locations?
 - e. Is the public given an opportunity to provide oral and/or written comments on the planning process?
 - f. Is the PIP periodically reviewed and updated to ensure its effectiveness?
 - g. Are plans/program documents available in an electronic accessible format, i.e. MPO website?

11. Does the area have a process for including environmental, state, other transportation,
historical, local land use and economic development agencies in the planning process?
SAFETEA-LU
a. How
b. Why not

RESOLUTION CONFIRMING TRANSPORTATION PLANNING PROCESS

RESOLUTION CERTIFYING THE CABARRUS-ROWAN METROPOLITAN PLANNING ORGANIZATION'S TRANSPORTATION PLANNING PROCESS FOR FY 2025

WHEREAS, the Transportation Advisory Committee has found that the Metropolitan Planning Organization is conducting transportation planning in a continuous, cooperative, and comprehensive manner in accordance with 23 U.S.C. 134 and 49 U.S.C. 1607;

WHEREAS, the Transportation Advisory Committee has found the transportation planning process to be in compliance with Sections 174 and 176 (c) and (d) of the Clean Air Act (42 U.S.C. 7504, 7506 (c) and (d);

WHEREAS, the Transportation Advisory Committee has found the Transportation Planning Process to be in full compliance with Title VI of the Civil Rights Act of 1964 and the Title VI Assurance executed by each State under 23 U.S.C. 324 and 29 U.S.C. 794;

WHEREAS, the Transportation Advisory Committee has considered how the Transportation Planning Process will affect the involvement of Disadvantaged Business Enterprises in the FHWA and the FTA funded planning projects (Section 1003(b) of ISTEA of 1991 (Pub. L. 102-240), Sec. 105(f), Pub. L. 97-424, 96 Stat. 2100, 49 CFR part 23);

WHEREAS, the Transportation Advisory Committee has considered how the Transportation Planning Process will affect the elderly and the disabled per the provision of the Americans With Disabilities Act of 1990 (Pub. L. 101-336, 104 Stat. 327, as amended) and the U.S. DOT implementing regulations (49 CFR parts 27, 37, and 38);

WHEREAS, the Cabarrus-Rowan Metropolitan Transportation Improvement Program is a subset of the currently conforming Cabarrus-Rowan Metropolitan Transportation Plan;

WHEREAS, the Transportation Plan has a planning horizon year of 2050, and meets all the requirements for an adequate Transportation Plan.

NOW THEREFORE, be it resolved that the Cabarrus-Rowan Urban Area Transportation Advisory Committee certifies the transportation planning process for the Cabarrus-Rowan Metropolitan Planning Organization on this the 27th day of March, 2024.

Chair,	 Transportat	ion Advisory	y Committee

Page 42 Printed on 3/24/24

Attachment # 7 Anticipated DBE Contracting Opportunities for 2024-25

Name of MPO: Caba	rrus-Rowan MPO	Check here if no anticipated DBE opportunities						
Person Completing F	Form: Phil Conrad	Telephone Nu	mber: <u>704-791-0608</u>					
Prospectus Task Code			Type of Contracting Opportunity (Consultant, etc.)	Federal Funds to be Contracted Out	Total Funds to be Contracted Out			
II-A-1	Network and Support Systems (Section 5303)	City of Concord	Consultant	\$15,601	\$19,501			
II-A-1	County-wide Long Range Public Transit Master Plan	City of Concord/MPO	Consultant	\$79,182	\$98,977			
Sample Entry:								
II-C-11	Transit Plan	Big City Planning	Consultant	\$48,000	\$60,000			

Note: This form <u>must</u> be submitted to NCDOT-PTD <u>even if</u> you anticipate <u>no</u> DBE Contracting Opportunities. Note "No contracting opportunities" on the table if you do not anticipate having any contracting opportunities.

Department

Evaluation

Page 43 Printed on 3/24/24

#6C (3/27/24)

Cabarrus-Rowan MPO Local Match Table

MPO Member	2020 Pop.	Percent	
Concord	105,240	28.24%	\$ 26,142
Rowan County	81,117	21.77%	\$ 20,150
Kannapolis	53,114	14.25%	\$ 13,194
Cabarrus County	52,396	14.06%	\$ 13,015
Salisbury	35,540	9.54%	\$ 8,828
Harrisburg	18,967	5.09%	\$ 4,711
Midland	4,684	1.26%	\$ 1,164
China Grove	4,434	1.19%	\$ 1,101
Landis	3,690	0.99%	\$ 917
Spencer	3,308	0.89%	\$ 822
Granite Quarry	2,984	0.80%	\$ 741
Rockwell	2,302	0.62%	\$ 572
Mount Pleasant	1,671	0.45%	\$ 415
E. Spencer	1,567	0.42%	\$ 389
Cleveland	846	0.23%	\$ 210
Faith	819	0.22%	\$ 203
Total	372,679		\$ 92,575

Page 44 Printed on 3/24/24

Cabarrus-Rowan Metropolitan Planning Organization

RESOLUTION

Approving the FY 2024-2025 Unified Planning Work Program

March 27, 2024

		and seconded byto a vote was duly adopted.	for the adoption of the following
Whereas	cooperatively in orde	2 1	ning program must be carried out portation projects are effectively allocated nization; and
Whereas	•	nas been designated as the recip ng Program funds; and	vient of Federal Transit Administration
Whereas		•	visory Committee agree that the Unified insportation planning for SFY 2024-2025.
Cabarrus		Planning Organization FY 202	ory Committee hereby endorses the 24-2025 Unified Planning Work Program
		*********	**
from the	•	•	ove is a true and correct copy of an excerpt ortation Advisory Committee, duly held on
		TAC Chair	
Subscrib	ed and sworn to me th	is <u>27th</u> day of March, 2024.	
			Notary Public
(Notary seal)		rioury ruone

Page 45 Printed on 3/24/24

CMAQ Projects Submitted since July 18, 2023

						Existing Project		
TIP#	Location	Project Type		deral Total	Prior CMAQ Award	Request	Local Total	Total
C-5603D	Old Concord Road (Ryan St to Jake Alexander Blvd)	Sidewalks	\$	1,608,468	\$ 331,200	\$ 1,277,268	\$ 402,117	\$ 2,010,585
C-5603H	Brenner Avenue	Sidewalk and Intersection Improvements	\$	1,589,158	\$ 608,000	\$ 981,158	\$ 397,289	\$ 1,986,447
BL-0060	Cox Mill Loop	Greenway and Bicycle/Pedestrian Bridge	\$	3,680,000	\$ 1,549,154	\$ 2,130,846	\$ 920,000	4,600,000
C-5603I	US 601/Flowes Store Rd/Miami Church Rd	Sidewalk and Intersection Improvements	\$	4,505,114	\$ 1,516,368	\$ 2,988,746	\$ 1,126,278	\$ 5,631,392
C-5502	Little Texas Road (Forest Park Dr to Mission Tripp St)	Sidewalk	\$	986,400	\$ -		\$ 246,600	\$ 1,233,000
New Project	Roberta Road and Main Street	Roundabout	\$	2,644,700	\$ -		\$ 661,176	\$ 3,305,880

Page 46 Printed on 3/24/24

From: <u>Eatman, Mark R</u>

To: Wannetta Mallette; Lukasina, Chris; Hagen, Chandler; Phil Conrad; Stafford, Jennifer; Cain, Aaron; Kelly

Fomenko; Gates, Randi P; brian.horton@wpcog.org; Meyer, Tyler; Venable, Greg; Cox, Diane; Nichols, Sara; Vicki Eastland; Karyl Fuller; Reedy, Jordan; rose; Salmons, James M; Garvin, Kelly A; Hunter Staszak; Portanova, Jennifer L; Murphy, Brian G; Mayhew, Brian K; Brumfield, Ryan M; Parrott, Tracy N; Upshaw, Ben; Keilson, David P; dhuffines@ncdot.gov; Blanton, William A; Kirk, Timothy M; jmcswain@ncdot.gov; Austin, Wanda H; Brutz.

Heather M; Orthner, Jason T; Navarro, Jonathan; Blanchard, Sheila J

Cc: Alavi, Jamal S; Hildebrandt, Heather J; Lacy, Kevin
Subject: Continuous CMAQ Application Process Update

Date: Tuesday, May 16, 2023 3:58:54 PM

Attachments: image001.png

Updated Fillable CMAQ Application June 2022.pdf

Importance: High

Good Afternoon CMAQ partners,

In the past we have asked you all to submit CMAQ projects on a yearly basis (typically in mid March). We are transitioning away from that yearly process to a continuous application process. What this means for you all is that applications can be submitted to TPD whenever you have a project to submit.

In terms of future review and awards, we will be looking at batches of projects on a quarterly basis. The end date for these quarters will be **March 31**, **June 30**, **September 30**, and **December 31**. If there are any special circumstances that require expedited review, please let us know and we'll do our best to process your request. Additionally, TPD may adjust this process if awards start to outpace available funding.

Additionally, we will be making some additional updates to the CMAQ process and will be updating our CMAQ Process document. More updates on that to come.

Please continue to use the current CMAQ application (attached) for application submittals. You can submit applications to me, and I'll place them on the CMAQ SharePoint site.

In the future we will be moving toward an online based application that will likely utilize SharePoint. I'll need some volunteers to help me test this system out, so let me know if you'd be interested in participating. More to come on that later as well so stay tuned.

If you have any questions or concerns, please feel free to contact me.

Thanks.

Mark R. Eatman, PE

Statewide Initiatives Engineer Transportation Planning Division North Carolina Department of Transportation

919-707-0970 mreatman@ncdot.gov

1 South Wilmington Street (Physical) 1554 Mail Service Center (Mail) Raleigh, NC 27699-1534

Page 47 Printed on 3/24/24



CMAQ & CRP Update

Mark Eatman, PE

5/23/2023

Connecting people, products and places safely and efficiently with customer focus, accountability and environmental sensitivity to enhance the economy and vitality of North Carolina

Page 48 Printed on 3/24/24

What is CMAQ & CRP?

- Federal grant programs to fund transportation projects that reduce harmful emissions
- CMAQ = Congestion Mitigation and Air Quality
 - Began in 1992
 - Intermodal Surface Transportation Efficiency Act (ISTEA)
 - Reduce CO, PM_{2.5}, PM₁₀, VOC, NO_X
- CRP = Carbon Reduction Program
 - Began in 2022
 - Infrastructure Investment and Jobs Act (IIJA)
 - Reduce CO₂

CMAQ & CRP Stats

- Call for CMAQ & CRP Projects Ended Mid-March
- CMAQ.
 - 25 Applications from MPOs and RPOs
 - ~\$29M in CMAQ funds requested
 - 10 Applications from Statewide partners
 - ~\$44M in CMAQ funds requested
 - Total of ~\$73M in CMAQ funds requested
- CRP
 - 49 Applications from RPOs, Divisions, and other internal NCDOT business units
 - ~\$61M in requested CRP funds requested
 - Working with NCDOT Planning and Programming on MPO projects (CRP-DA)

_

ncdot.gov CMAQ & CRP Update

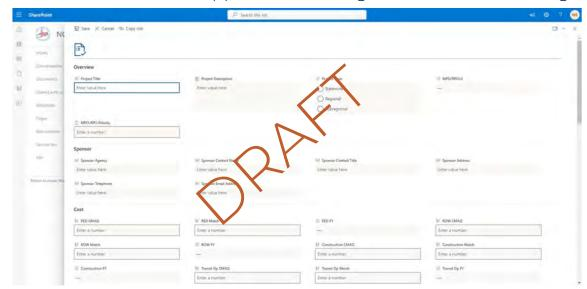
CMAQ & CRP Process Updates [1/2]

- Accepting applications continuously
 - Starts now
 - Applies to both CMAQ and CRP
- NCDOT will review applications in batches on a quarterly basis
 - March 31st
 - June 30th
 - September 30th
 - December 31st
- Goal is to over program CRP and CMAQ due to low obligation rates
- NCDOT may throttle applications in the future based on funding availability
- Working with interagency partners to streamline application approvals
- Updated process document coming soon

4

CMAQ & CRP Process Updates [2/2]

- Moving applications online
 - Use PDF application until live
- Utilize SharePoint for applications storage and database management



• Need volunteers to test out system!

ncdot.gov CMAQ & CRP Update

CMAQ & CRP Next Steps

- CMAQ Award Letters → May/June 2023
- CRP Award Letters → June 2023
- Updated CMAQ Guidance Document → June 2023
- CRP Strategy Report Meeting → June 2023

U

Page 53 Printed on 3/24/24

CABARRUS-ROWAN MPO RESOLUTION ENDORSING CANDIDATE CMAQ PROJECT PROPOSALS

WHEREAS, the Infrastructure Investment and Jobs (IIJ) Act (Public Law 117-58, November 15, 2021) continues the Congestion Mitigation and Air Quality Improvements Program (CMAQ) (23 U.S.C. 149); and

WHEREAS, CMAQ is a Federal program that funds transportation projects and program in air quality non-attainment and maintenance areas to help achieve and maintain national standards for pollutants; and

WHEREAS, the NCDOT administers the CMAQ program on behalf of non-attainment and maintenance areas within North Carolina; and

WHEREAS, the CRMPO has administered a CMAQ project selection process among local area jurisdictions in air quality non-attainment and maintenance counties; and

WHEREAS, the resulting candidate project proposal meets the requirements of CMAQ and the guidelines established by NCDOT to administer the program; and

WHEREAS, upon approval of the candidate project proposal for CMAQ funding by the NCDOT, the CRMPO will amend the Metropolitan Transportation Plan and the MTIP to include this project;

NOW THEREFORE, be it resolved that the CRMPO endorses the attached listing of proposed CMAQ candidate projects provided here on this, the <u>27th</u> day of <u>March 2024</u>.

I, <u>Brittany Barnhardt</u>, TAC Chair, do hereby certify that the above is a true and correct copy of the action of the CRMPO Transportation Advisory Committee duly held on this, the <u>27th day</u> of <u>March 2024</u>.

Brittany Barnhardt, Chair Transportation Advisory Committee

Cabarrus-Rowan MPO NCDOT Division 9 Transportation Update March 2024

TIP / WBS No.	Description	Let Date	Completion Date	Status	Construction Cost	Contractor	Project Administrator	Comments
TIF / WB3 NO.	Description	Let Date	-	ROJECTS UNDER CON		Contractor	Project Administrator	Comments
B-4626 38443.3.3 (C204446)	Replace Bridge #3 (EBL), and apply Bridge Preservation Treatment to Bridge #8 (WBL), over Yadkin River/W-S SB RR on NC 49 in Rowan County	February 1, 2022	April 30, 2025	50% Complete	\$13,777,568	Smith-Rowe	Eric Goldston (704) 630-3220	Smith-Rowe preparing SIP's and steel for unit 1 & 2 decks. Unit 3 demolition and substructure repair still delayed due to CSX/WSS flagger availability. Estimated completion mid-2025.
17BP.9.R.76 (DI00269)	Replace Bridge #81 on SR 1926 (Hannah Ferry Rd) over Deals Creek in Rowan County	August 23, 2023	May 3, 2024	30% Complete	\$932,023	Dellinger, Inc.	Eric Goldston (704) 630-3221	Dellinger currently working on end bent and wingwall construction. Project has experienced delays due to rainfall and flooding of Yadkin River.
17BP.9.R.85	Replace Bridge #198 and Bridge #199 over Crane Creek on SR 2529 (St. Paul Church Rd) in Rowan County	October 25, 2023	January 22, 2025	0% Complete	\$1,213,212	R.E. Burns & Sons Company, Inc.	Eric Goldston (704) 630-3221	R.E. Burns & Sons Company, Inc. has been awarded the contract based on the bid submitted 10/25/23. Work expected to begin on 1/22/24. Road expected to be opened to traffic on 7/26/24.
U-5738 50163.3.1 (C204426)	Widen to multiple lanes on SR 2528 (Julian Rd) from US 601 (Jake Alexander Blvd) to SR 2667 (Summit Park Dr) in Salisbury	March 28, 2022	January 28, 2025	50% Complete	\$13,039,376	J. T. Russell and Sons	Eric Goldston (704) 630-3220	Traffic shifted to new alignment on 12/8/23. JTR working on phase II of bridge, culvert extension, and roadway. Estimated completion early 2025.
2023CPT.09.07.10801 2023CPT.09.08.20801 (C204811)	Milling, resurfacing, and shoulder reconstruction on 1 section of US-70, US-29, and NC-150, and 5 sections of secondary roads.	March 15, 2023	September 15, 2024	0% Complete	\$4,651,490	J. T. Russell and Sons	Kelly Seitz (704) 630-3200	No work planned to start on the project until April 15, 2024.
2024CPT.09.07.10801 2024CPT.09.08.20801	Shoulder reconstruction, resurfacing and milling on 1 section of US 70 both East and West, 1 section of NC150, and 8 sections of secondary roads.	February 20, 2024	ТВА	0% Complete	TBA	TBA	Kelly Seitz (704) 630-3200	Project bid date is February 20, 2024.
2024CPT.09.14.20802.3 (DI00338)	Asphalt Surface Treatment, 23 Sections in Rowan County	April 8, 2024	ТВА	0% Complete	\$803,139	Whitehurst Paving Company, Inc.	Kelly Seitz (704) 630-3200	
49321.3.11 (DI00341)	Multiple Freeway and Expressway Ramp Pavement Markings in Davidson, Davie, Forsyth, Rowan, and Stokes County	April 8, 2024	ТВА	0% Complete	\$431,240	Hickory Sealing and Striping, Inc.	Kelly Seitz (704) 630-3200	
B-5772 45728.3.1	Replace Bridge #66 over Norfolk Southern RR on SR 1724 (Hurley School Rd) in Rowan County	October 1, 2022	November 26, 2025	29% Complete	\$2,880,727	Smith-Rowe	Kelly Seitz (704) 630-3200	Road was closed on October 23, 2023. Smith Rowe has installed the temporary waterline bridge and currently working on building end bents. Estimated completion with road opening by May 30, 2025.
R-5789H (DI00303)	ADA Ramps, Curb and Gutter, Sidewalk Construction on various routes in Davidson, Davie, Forsyth, Rowan, and Stokes.	October 31, 2022	ТВА	60% Complete	\$964,376	Carolina Group Properties LLC	Kelly Seitz (704) 630-3200	Contractor is currently working in China Grove on replacing WCR. All work in Cleveland, Granite Quarry, Rockwell, Salisbury and Spencer is completed. Crews will also be working in Landis.
			Р	ROJECTS UNDER DEV	ELOPMENT			
P-5726 47604.3.1 (C204343)	NS Main - Construct Track Improvements, Second Platform, Pedestrian Underpass, Sitework, Retaining Wall, and Signalling Equipment	March 17, 2026	ТВА	ROW Acquisition in progress	\$10,800,000	ТВА	Sam Coleman (919) 707-4158	Raleigh Let - Pending execution of rail agreement.
P-5726A	Salisbury train station second platform and pedestrian underpass.	February 28, 2025	TBA	ROW Acquisition in progress	\$2,900,000	ТВА	Sam Coleman (919) 707-4158	Division POC
P-5726B	Salisbury Norfolk Southern crossover relocation.	March 29, 2024	TBA	ROW Acquisition in progress	\$4,000,000	TBA	Sam Coleman (919) 707-4158	NON-DOT Let
P-5733 47612.3.1	NS Main - Rowan County - Upgrade Station Building, expand waiting space and surface parking	October 15, 2025	ТВА	ROW Acquisition 2025	\$5,419,000	TBA	Sam Coleman (919) 707-4158	NON-DOT Let - NCDOT is working with the City now to develop a project agreement for this project.
R-5860A	Proposed Misenheimer Bypass to proposed Rockwell Bypass. Upgrade roadway and access management.	September 17, 2028	ТВА	ROW Acquisition Sept. 17, 2027	\$46,200,000	ТВА	Colin Mellor (919) 707-6139	Raleigh Letting (LET)

Cabarrus-Rowan MPO NCDOT Division 9 Transportation Update March 2024

TIP / WBS No.	Description	Let Date	Completion Date	Status	Construction Cost	Contractor	Project Administrator	Comments
				PROJECTS UNDER DEV	ELOPMENT			
Y-5500IA 80000.2.1.12	SR 1526 (Henderson Grove Church Rd) RR Crossing #724 362M Closure	May 29, 2024	TBA	ROW and Utility Relocations Complete	\$4,150,000	ТВА	Brian Gackstetter (919) 707-4131	Division POC Let (DPOC) - ROW Plans Complete (RPC)(09/02/2021). STIP Amendment approved by MPO for funding source change.
W-5709E 44855.3.5	Construct Roundabout and other safety improvements at Intersection NC 153 (Rice Street) and SR 1197 (Cannon Farm Rd) in China Grove	August 28, 2024	TBA	ROW Acquisition in progress. Utility relocations being scheduled.	\$2,800,000	TBA	Matt Jones (336) 747-7800	Division POC Let (DPOC) - Project is progressing with design and right of way acquisition. Right of way acquisitions are being finalized, working to begin utility relocations.
HE-0009	NC 152 Improvements with Proposed Access Road East of I-85/US 601 in China Grove	April 24, 2024	TBD	ROW Acquisition in progress	\$6,300,000	TBD	Ryan Newcomb (336) 747-7800	Economic Development project. PE work has started. 25% plans are complete. Hydro approved. 65% plans are complete. The developer is responsible for ROW acquisition and utility relocations. Final plans are complete pending ROW acquisition and utility relocations. Let date has been delayed to April due to delays by the developer acquiring the needed R/W and utility relocations being completed.
U-5901 44705.3.1	Airport Parkway –Construct 2-lane roadway on Multilane right of way in new location from SR 1710 (Harrison Rd) near US 70/601 (Jake Alexander Blvd) to SR 2539 (Peach Orchard Rd) at US 29 in Salisbury	2030	ТВА	Planning/Design in Progress ROW Acquisition 2027	\$39,502,000	ТВА	Ryan Newcomb (336) 747-7800	DDRL - Raleigh Let. Express design update in progress to update project estimate. Project is now on the PE Move Forward List. NTP for PE work issued 1/17/23. Project website updates are complete. Start of study letters have been sent. Merger Screening meeting held October 12, 2023. Working on CP1 packet. Planning for CP1 meeting in early 2024. Coordinating fina pre-CP1 meeting with local representatives for March 2024.
U-6062 47486.3.1	Upgrade SR 2739 (N. Main St and S. Main St) to incorporate Bicycle Lanes and Sidewalks, from SR 2000 (Jackson Park Rd/N. Loop Rd) in Kannapolis to SR 1211 (Kimball Rd) in China Grove	2031	ТВА	ROW Acquisition 2028	\$28,400,000	TBA	Ryan Newcomb (336) 747-7800	DDRL - *The PE work for this project has been temporarily suspended.* Express design update in progress to revise project estimate.
U-6130 48321.3.1	Construct ramp and intersection improvements on US 29 at NC 152 in China Grove	Funded for Preliminary Engineering Only	Funded for Preliminary Engineering Only	Funded for Preliminary Engineering Only	\$2,000,000	Funded for Preliminary Engineering Only	Ryan Newcomb (336) 747-7800	Division POC (DPOC) *The PE work for this project has been temporarily suspended.* Express design update in progress to revise project estimate.
			STA	TE FORCES CONSTRUC	TED PROJECTS			
48921	Construct right turn lane on SR 1210 (Old Beatty Ford Rd) at US 29.	May 31, 2024	ТВА	ROW Acquisition complete. Utility relocations are required.	\$361,000	State Forces	Matt Jones (336) 747-7800	High Impact Low Cost (HILC) project - On schedule. ROW has been settled. Town of Landis will relocate project specific Fire Hydrant this Winter. Signal plans are complete. Windstream design complete and scheduled to be moved in March 2024.
SM-5709G	Construct left turn lane on NC 152 at US 29 in China Grove	August 31, 2023	ТВА	Under Construction	\$290,000	State Forces	Matt Jones (336) 747-7800	The majority of the work is complete. Installation of the signal loops is outstanding to complete the signal upgrade.
		<u>I</u>	DIVISION	BRIDGE PROJECTS UN	DER DEVELOPMENT			
15BPR.74	Bridge Rehabilitation - Bridge #137 and #465 on I-85 over Yadkin River	April 15, 2025	TBA	TBA	\$4,200,000	ТВА	Daniel Dagenhart (336) 747-7800	In development
17BP.9.R.86	Replace Bridge #205 over Grant's Creek on SR 1516 (Airport Rd) in Rowan County	May 29, 2024	ТВА	ROW Acquisition Complete	\$1,000,000	ТВА	Daniel Dagenhart (336) 747-7800	Project is on schedule.
17BP.9.R.96	Replace Bridge #254 over Kerr Creek on SR 1547 (Caldwell Rd) in Rowan County	February 11, 2026	ТВА	ROW Acquisition in progress	\$900,000	ТВА	Daniel Dagenhart (336) 747-7800	Planning and Design underway.
BP9-R004 BP9-R004.3 (formerly 17BP.9.R.78)	Replace Bridge #235 over Unnamed Creek on SR 1322 (Ebenezer Rd) in Rowan County	November 13, 2024	ТВА	ROW Acquisition in progress	\$750,000	ТВА	Daniel Dagenhart (336) 747-7800	Planning and Design underway.

Cabarrus-Rowan MPO NCDOT Division 9 Transportation Update March 2024

	1							
TIP / WBS No.	Description	Let Date	Completion Date	Status	Construction Cost	Contractor	Project Administrator	Comments
			DIVISION	BRIDGE PROJECTS UN	DER DEVELOPMENT		1	
BP9-R012 BP9-R012.3 (formerly 17BP.9.R.105)	Replace Bridge #108 over Tuckertown Reservoir on SR 1004 (Stokes Ferry Rd) in Rowan County	August 27, 2025	TBA	ROW Acquisition in progress	\$1,500,000	ТВА	Daniel Dagenhart (336) 747-7800	Planning and Design underway.
			L	OCALLY ADMINISTERED	PROJECTS			
BL-0034	US 601 from north of Kelsey Scott Park Greenway to end of Salisbury Mall project in Salisbury. Construct sidewalk connections to Salisbury Greenway/Carolina Thread Trail.	September 30, 2025	ТВА	ROW Acquisition September 01, 2025	\$845,040	ТВА	Wendy Brindle (704) 638-5201	Non-DOT let (LAP) - City of Salisbury - PEF working on scope and schedule update.
C-5603D 43713.3.4	Construct sidewalks on Old Concord Rd from Ryan St to Jake Alexander Blvd	April 30, 2024	ТВА	ROW Acquisition in progress	\$414,000	ТВА	Wendy Brindle (704) 638-5201	Non-DOT let (LAP) - City of Salisbury - Reviewing final plans. The City has received ROW phase authorization. Need ROW certification to ask for construction authorization. City has updated plans to 2024 spec.
C-5603H 43713.3.8	Brenner Ave from Statesville Blvd. to W Horah St and Brenner Ave. at Link Ave. in Salisbury	September 1, 2024	ТВА	ROW Acquisition in progress	\$643,000	TBA	Wendy Brindle (704) 638-5201	Non-DOT let (LAP) - City of Salisbury - in design. The City has received ROW phase authorization. 100% Plans and Proposal have been reviewed and comments provided 12-13-23.
EB-5619B 56033.3.3	Grants Creek Greenway - Construct Multi-use trail from Kelsey Scott Park to Forestdale Dr in Salisbury	September 29, 2024	ТВА	ROW Acquisition in progress	\$1,439,000	ТВА	Wendy Brindle (704) 638-5201	NON-DOT let (LAP) - ROW and Design issues.
HL-0049	US 70 / US 601 (Jake Alexander Blvd) to Milford Hills Rd in Salisbury. Construct Median; Construct roundabout at Milford Hills Rd.	September 30, 2024	ТВА	ROW Acquisition April 1, 2024	\$830,000	ТВА	Wendy Brindle (704) 638-5201	Non-DOT let (LAP) - PE funding was requested on 7/19/23. BOT approved funds on September 2023 agenda. PEF selected and kickoff meeting completed.
HL-0064	US 29 Main Street from Kerr Street to Horah Street in Salisbury. Safety Improvements.	February 28, 2025	ТВА	ROW Acquisition Dec. 31, 2024	\$6,021,000	TBA	Wendy Brindle (704) 638-5201	On schedule. NCDOT reviewing 50% plans submitted 02/16/24.
EB-5861	Third Street Greenway from 3rd Street to Yadkin River in Spencer. Construct alternate route, including spur from Grants Creek	September 30, 2024	ТВА	ТВА	TBA	TBA	Joel Taylor (704) 633-5331	Non-DOT let (LAP) - Municipal Agreement in place.

	TIP/WBS No#	DESCRIPTION	LET DATE	COMPLETION DATE	STATUS	CONSTRUCTION COST	CONTRACTOR	PROJECT ADMINISTRATOR	COMMENTS		
R	RAILROAD PROJECTS										
Α	PROJECTS UNDER DEVELOPMENT										
(I L R O	Y-4810K	Rogers Lake Road Grade Separation over NA/NCRR Railroad and closure at Grade Crossing N.724408Y in Kannapolis	November 2022	December 2026	21.97 % Complete	16.3M	NJR Group, Inc.	NCDOT Michael Mariano 704-983-4400	Project is currently under CONstruction. Estimated completion date is December 12, 2026.		
A D	P-5725	Kannapolis Train Station Second Platform and Pedestrian Overpass	June 2025	TBD		13.4 M	TBD	NCDOT Brad Smythe 919-707-4118	Utility Relocations being performed. Pending Railroad CONstruction Agreement completion.		
	I-85 PROJECT										
I	PROJECTS UNDER DEVELOPMENT										
8 5	I-3802AA	I-85 Installation of Fiber Optic Communications Network, CCTV and DMS System for I-3802A project	February 2023	January 2025	5.63% Complete	2.1 M	Traffic Control Devices	NCDOT Michael Mariano 704-983-4400	Project is currently under CONstruction. Allotted 510 days to Complete construction.		
	URBAN PROJECTS										
ACTIVE CONSTRUCTION PROJECTS											
UR	U-3440	NC 3 Kannapolis. U-2009 (Westside Bypass)-TO-SR 1691 (Loop Road). Widen existing route to multi-lane facility	November 2016	Summer 2024	97% Complete	34.1 M	JT Russell	NCDOT Jon Hinson 980-523-0085	Project under CONstruction. The mainline is open to thru traffic. Inside lanes are closed to finish grass medians and concrete islands. Anticipated completion Summer 2024.		
В				PROJECT	S UNDER DEVEL	OPMENT					

Page 58 Printed on 3/24/24

	TIP/WBS No#	DESCRIPTION	LET DATE	COMPLETION DATE	STATUS	CONSTRUCTION COST	CONTRACTOR	PROJECT ADMINISTRATOR	COMMENTS
A N P R	U-5761	NC 3 (Dale Earnhardt Blvd.) Kannapolis Improve Intersection of NC 3 and US 29/601	R/W-2022 LET 2025	2027 PROJECTED	90% Plans R/W 60%	10.9 M	RS&H	NCDOT Donald Griffith 704-983-4418	ROW Acquisition has been paused due to utility revisions and will resume once markups are complete. Anticipated Schedule Change Request was sent 8/23/2023 to reflect 2025 LET. Schedule change IS complete and properly reflected in SAP.
O J E C	U-6032	Mallard Creek Road (SR- 2467)/ Derita Rd (SR-1445) from I-485 to Concord Mills Blvd. Widen to 6 lanes	R/W-2022 LET 2025	2027 PROJECTED	75% Plans	25 M	KCI		Currently in Design. PE work continuing. ROW Acquisition paused due to Duke Energy mark-up. Schedule Change Request is anticipated due to the delay in utilities. PM will provide update when SCR has been sent.
S	U-5956	US 29 Concord. Realign Union Cemetery Road to Intersect US 29 at Rock Hill Church Road	R/W-2022 LET 2025	2027 PROJECTED	75% Plans	18.7 M	Kimley-Horn	NCDOT Randy Bowers 704-983-4400	ROW Acquisition in progress.
	U-3415A	SR 1394 Poplar Tent Rd. Concord Derita Road to George Liles Pkwy. Widen to 4 lane divided	R/W-2024 LET-2027	2029 PROJECTED	15 % Plans	20.5 M	TBD	NCDOT Donald Griffith 704-983-4418	PROJECT IS BEING RESTARTED and moving forward. Working toward 25% plans.
	U-6029	SR 1394 Poplar Tent Rd. Concord Derita Road to NC 73. Widen to 4 lanes						NCDOT Sean Epperson 704-983-4400	PROJECT NOT FUNDED

CONGESTION PROJECTS

	HIGHWAY SAFETY PROJECTS								
ACTIVE CONSTRUCTION PROJECTS									
47866/ SS-4910CK	Poplar Tent Rd. at Rock Hill Church Road & Eva Drive Concord Intersection improvements	March 2023	MAY 2024	8.23% Complete Page 59	1.48 M	NJR Group	NCDOT Michael Mariano 704-983-4380	Project began in July however it was halted due to utility conflicts. Conflicts haverinted be ভাষি পত্তি।ved and crews are back to work.	

	TIP/WBS No#	DESCRIPTION	LET DATE	COMPLETION DATE	STATUS	CONSTRUCTION COST	CONTRACTOR	PROJECT ADMINISTRATOR	COMMENTS
				PROJECT	S UNDER DEVEL	OPMENT			
s	W-5710AO	Salisbury-Concord Road/ Old Concord Rd. Kannapolis to Irish Potato Road. Install Roundabout	December 2023	Summer 2024	75% ROW	1.15 M	TBD	NCDOT Donald Harward 704-983-4400	Project Approved to move forward. Project has been awarded. Clearing to begin January 2024 with CONstruction set for Summer 2024.
A	HS-2010M	Various Locations - wrong way markings and signs	February 2024	350 days	Awarded	675K	TMI Services	NCDOT Jared Mathis 704-983-4400	
F		NC 73. Install rumble strips and long life pavement markings.	March 2024	TBD		1.1 M	TBD	NCDOT Jared Mathis 704-983-4400	From Cabarrus/Mecklenburg County Line to 6700 Davidson Hwy, From Gold Hill Road to Radcliff Road, From Blueberry Street (Cabarrus County) to Blake Road Stanly County)
E	HS-2010P	NC 49; US 601; and, NC 3. Install rumble strips and long life pavement markings.	March 2024	TBD		1.4 M	TBD	NCDOT Jared Mathis 704-983-4400	NC 49 From N. Drive to just West of Private Drive, US 601 From Jim Sossoman Road to just South of Flowe Store Road, and NC 3 from October Lane to the Iredell County Line.
т	HS-2010Q	NC 49 @ Old Airport Road - Covert to RCI	Spring 2027					NCDOT Donald Harward 704-983-4400	
Υ	HS-2010R	Robinson Church Road Near Peach Orchard Road - Wedge, Widen, Shoulders, grad Ditch	Summer 2027					NCDOT Donald Harward 704-983-4400	
	I H6-3010D	NC 24/27 and Bethel School Road Half RCI	February 2024	TBD		392 K	TBD	NCDOT Donald Harward 704-983-4400	Project advertised and LET was held on 2/21/2024. CONstruction slated to begin April 2024.
	HS-2010F	NC 24/27 and Pine Bluff/Reed Mine Road RCI	February 2024	TBD		750 K	TBD		Project advertised and LET was held on 2/21/2024. CONstruction slated to begin March 2024.
	HS-2010H	NC 49 and Zion Church Road RCI	May 2025	TBD		1.95 M	TBD	NCDOT Donald Harward 704-983-4400	Project Currently in Design.

BRIDGE PROJECTS
ACTIVE CONSTRUCTION PROJECTS

	TIP/WBS No#	DESCRIPTION	LET DATE	COMPLETION DATE	STATUS	CONSTRUCTION COST	CONTRACTOR	PROJECT ADMINISTRATOR	COMMENTS
	BP10.C002	Pipe 120247 St. Stephens Road / Mt. Pleasant Replace Pipes over Butcher Branch	September 2023	Spring 2024	71.34% Complete	800 K	Kemp Sigmon	NCDOT Michael Mariano 704-983-4380	Culvert is Complete. Grading & paving will be completed as weather & daily temperature allow.
	B-5808	Bridge 120057 & 120059 (US 29/601) over Irish Dutch Buffalo Creek near Poplar Tent Road	July 2023	FALL 2026	23.08% Complete	11.7 M	Dane Construction	NCDOT Michael Mariano 704-983-4380	Girders have been set on Stage I. SB traffic should be switched to Stage I Bridge in Spring '24.
B	B-5810	Bridge 120022 /NC24-27. Locust, NC. Replace bridge over Rocky River	August 2022	July 2024	88.75% Complete	6.1 M	Dane Construction		Bridge is slated to be open for a single lane of traffic by mid February 2024.
R	B-5375	Bridge120 137 / SR 1132 (Miami Church Road) Mt. Pleasant over Dutch Buffalo Creek	July 2022	November 2023	100% Complete	1.2 M	NJR Group	NCDOT Michael Mariano 704-983-4380	PROJECT IS COMPLETE
ı		Bridge 120132 / NC 73 over Dutch Buffalo Creek	January 2022	April 2024	63.71 % Complete	4.3 M	NJR Group	704-983-4380	CONstruction began in March 2022. Work was delayed due to lack of available ductile iron pipe. Deck, Approaches and Bridge Rail have been poured.
lь				PROJECT	S UNDER DEVEL	OPMENT			
		Bridge 120109 / SR 1706 Kannapolis Bridge on (East First Street) over US 29	Fall 2024	TBD		5.8 M	TBD	NCDOT Garland Haywood 704-983-4400	Currently in design. ROW acquisition & Permitting in progress. LET has been delayed.
G	17BP.10.R.110	Bridge 120105 / E. Gold Hill Road Mt. Pleasant Replace bridge over branch of Big Bear Creek	Spring 2025	Spring 2026		895 K	TBD	NCDOT Garland Haywood 704-983-4400	Project Currently in Design - LET date accelerated in response to additional funding.
E	BP10.R010	Bridge 120245 / SR 1309 (Stough Road) over Wolf Meadow Creek	N/A	N/A		2.5 M	TBD		PROJECT IS BEING OMITTED: This bridge was rehabillitated to extend the life of the facility. It will be replaced under the R-2246A Stough Road widening project.
P	BP10.R015	Bridge 120129 / SR 2635. (Old Airport Road) Concord over Cold Water Creek	Winter 2027	Spring 2029	Page 61	1.3 M	TBD	NCDOT Garland Haywood 704-983-4400	Project Currently in Design - LET date accelerated in response to additional fundinged on 3/24/24

	TIP/WBS No#	DESCRIPTION	LET DATE	COMPLETION DATE	STATUS	CONSTRUCTION COST	CONTRACTOR	PROJECT ADMINISTRATOR	COMMENTS
	BR-0181	Bridge 120062 / SR 2180 (Lane St.) over Lake Fisher	Fall 2027	TBD		TBD	TBD	NCDOT Garland Haywood 704-983-4400	Bridge Project was scoped on July 25, 2023 and design work is underway.
R	BR-0244	Bridge 120033 / SR 1625 (Rogers Lake Rd.) over Irish Buffalo Creek	Summer 2027	TBD		TBD	TBD	NCDOT Garland Haywood 704-983-4400	Bridge Project to be scoped in Fall 2023 to develop replacement plans.
0	BP10.R034	Bridge 120073 / SR 2416 (Mt Olive Road) Mt. Pleasant over Branch of Dutch Buffalo Creek	Fall 2026	Fall 2027		750 K	TBD	NCDOT Randy Bowers 704-983-4400	Project Currently in Design. Contract LET delayed 2 years due to estimated cost of CONstruction potential and funding source.
J	BP10.C010	Bridge 120301 / SR 2608 (Hahn Road) over Little Bear Creek	TBD	TBD		\$800K	TBD	NCDOT Garland Haywood 704-983-4400	PROJECT REMOVED from current program to allow other projects listed to advance in LET dates. Will re-evaluate bridge in the future.
	BP10.R047	Bridge 120083 / SR 2408 (Gold Hill Road) over Dutch Buffalo Creek	Winter 2025	Summer 2027		900 K	TBD	NCDOT Garland Haywood 704-983-4400	Project Currently in Design - LET date accelerated in response to additional funding.
С	BP10.R055	Bridge 120292 / Mauney Road Mt. Pleasant Replace bridge over Little Meadow Creek	Winter 2025	Fall 2026		750 K	TBD	NCDOT Garland Haywood 704-983-4400	Project Currently in Design with two month delay in LET schedule for additional time for ROW and Utilties.
T	BP10.C003	Bridge 120050 / SR 2113 (Penninger Road) over Br. Of Cold Water Creek	Fall 2029	Fall 2030		\$870K	TBD	NCDOT Garland Haywood 704-983-4400	Project Currently in Design with two month delay in LET schedule for additional time for ROW and Utilties.
S	BP10.R019	Bridge 120173 / SR 1169 (Peach Orchard Road) Harrisburg over McKee Creek	LET Date beyond 2026. Currently not established	TBD		500 K	TBD	NCDOT Garland Haywood 704-983-4400	Plan Development will proceed when LET has been scheduled and confirmed.
	BP10.C001	Bridge 120219 / SR 2710 (Walker Road) Concord over Adams Creek	LET Date beyond 2026. Currently not established	TBD		450 K	TBD	NCDOT Garland Haywood 704-983-4400	Plan Development will proceed when LET has been scheduled and confirmed.

Page 62 Printed on 3/24/24

TIP/WBS No#	DESCRIPTION	LET DATE	COMPLETION DATE	STATUS	CONSTRUCTION COST	CONTRACTOR	PROJECT ADMINISTRATOR	COMMENTS
BP10.R031	Bridge 210 / SR 1006 (Mt Pleasant Road) Mt. Pleasant over Bost Creek	LET Date beyond 2026. Currently not established	TBD		550 K	TBD	NCDOT Garland Haywood 704-983-4400	Plan Development will proceed when LET has been scheduled and confirmed.

					IPAL PRO				
				ACTIVE C	ONSTRUCTION PI	ROJECTS			
M U	U-6098/47706	(PHASE II) Cabarrus County -Various; Left turn lane at NC 73 and SR 1430 // Turn lanes at access rd. NC 73 // RAB SR 1620 & SR 1621 // Extend storage I- 85 ramps	Spring 2023	Summer 2024	30% Complete*	2.7 M	Sealand Contractors Corp.	NCDOT Jeff Burleson	Phase I is completed. *A small section of Phase II was completed during the CONstruction of Phase I. Anticipated completion Date: June 2024.
				PROJECT	S UNDER DEVEL	OPMENT			
N I C	BL-0043	N Washington St (NC 73 to Park Drive) Sidewalk, C&G, widening, sharrows	September 2024	TBD	PROJECT STATUS CHANGE	524 K	TBD	Mt Pleasant NCDOT Jeff Burleson 704-983-4400	Town has stated that they plan to cancel this project and use other Grant funding outside of the LAP process. Waiting for official request and then will begin process of cancelling the project and settling up the bill.
P A	C-5603I	US 601 From Flowe Store Road to Zion Road with US 601 and Flowe Store Road. Sidewalk and intersection improvements	September 2024	TBD		1.5 M	TBD	Jeff Burleson	Awaiting (75%) plans submittal. ROW Authorization proposed 3/1/24.
L	EB-5732	SR 2894 (Concord Mills Blvd.) Concord Construct Sidewalks on Concord Mills Blvd. and portions of Weddington Road from US 29 to SR 1431	R/W 2024 LET 2026	2027		11 M	НИТВ	Terry Burleson	PROJECT IS REACTIVATED Additional funding is needed to move forward.
Р	C-5603F	Bethpage Road From South Main Street to Leonard Avenue and from Westgreen Drive to Klondale Avenue sidewalk	July 2025	TBD		208 K	TBD	Kannapolis NCDOT Jeff Burleson 704-983-4400	Waiting on revised ROW plan submittal and CE.

Page 63 Printed on 3/24/24

	DESCRIPTION	LET DATE	COMPLETION DATE	STATUS	CONSTRUCTION COST	CONTRACTOR	PROJECT ADMINISTRATOR	COMMENTS
EB-5844	Little Texas Road Lane Street to Dale Earnhardt Blvd sidewalk	September 2025	TBD		2.1 M	TBD	Kannapolis NCDOT Jeff Burleson 704-983-4400	ROW plans due 3/24.
HL-0062	Cedar Dr-Access	March 2025	TBD		6.5 M	TBD	Harrisburg NCDOT Jeff Burleson 704-983-4400	Working on PEF selection and rate approval.
HL-0063	NC 49-Intersection Improvement and Roadway	March 2025	TBD		4.2 M	TBD	Harrisburg NCDOT Jeff Burleson 704-983-4400	Working on PEF selection and rate approval.
HL-0001	Improvements (Moss Drive	December 2025	TBD		3.9 M	TBD		(PE, ROW, CON) PE funds approved 8/17/22. RK&K selected as PEF and rates/contract apprvd. Starting design talks and environmental.
BL-0060	Greenway & Bicycle/Ped	August 2025	TBD		1.9 M	TBD		CON PHASE ONLY Agreement executed 1/20/23.
		February 2025	TBD		1.5 M	TBD		PE Funds Auth 11/2/23. Awaiting PEF selection process.
RI -MX/ I		September 2024	TBD		1.6 M	TBD	Concord NCDOT Jeff Burleson 704-983-4400	Agreement Application was submitted on 12/15/2023.
	HL-0062 HL-0063 HL-0001 BL-0060 BL-0086	Blvd sidewalk NC 49 from Morehead Rd to Cedar Dr-Access Management Improvement Caldwell Rd from US 29 to NC 49-Intersection Improvement and Roadway Extension Poplar Tent Road Improvements (Moss Drive to Fullerton PI Drive) Cox Mill Road Loop Greenway & Bicycle/Ped bridge BL-0086 Hickory Ridge Rd and Stallings Rd sidewalks	HL-0062 NC 49 from Morehead Rd to Cedar Dr-Access Management Improvement Caldwell Rd from US 29 to NC 49-Intersection Improvement and Roadway Extension Poplar Tent Road Improvements (Moss Drive to Fullerton PI Drive) Possible Cox Mill Road Loop Greenway & Bicycle/Ped bridge BL-0086 BL-0086 Elm Ave, Glenn St, Crowell September	HL-0062 NC 49 from Morehead Rd to Cedar Dr-Access Management Improvement Caldwell Rd from US 29 to NC 49-Intersection Improvement and Roadway Extension Poplar Tent Road Improvements (Moss Drive to Fullerton PI Drive) Pl-0060 Cox Mill Road Loop Greenway & Bicycle/Ped bridge BL-0060 Hickory Ridge Rd and Stallings Rd sidewalks Elm Ave, Glenn St, Crowell September TBD	Street to Dale Earnhardt Blvd sidewalk Codd Sidewalk Code	BI-0086 RC 49 from Morehead Rd to Cedar Dr-Access Management Improvement March 2025 March 2025 TBD 6.5 M March 2025 TBD 6.5 M March 2025 TBD 6.5 M March 2025 TBD 4.2 M August 2025 TBD 3.9 M TBD 3.9 M TBD 1.5 M TBD 1.5 M TBD 1.6 M TBD 1.6 M	Street to Date Earnhardt Blvd sidewalk HL-0062	EB-5844 Street to Dale Earnhardt Blvd sidewalk 2025 TBD 2.1 M TBD Jeff Burleson 704-983-4400 HL-0062 NC 49 from Morehead Rd to Cedar Dr-Access Management Improvement Caldwell Rd from US 29 to NC 49-Intersection Improvement and Roadway Extension Polar Tension Name of Total T


R		RURAL PROJECTS									
U		PROJECTS UNDER DEVELOPMENT									
R A L	R-2246A	George Liles Parkway Concord NC 49 to Roberta Road. Widen to Multi-Lanes	R/W 2028 LET 2030	TBD		16.5 M	TBD	NCDOT Travis Preslar 704-983-4400	PROJECT IS BEING RESTARTED. Design firm is currently working on scope and fee.		

	VARIOUS PROJECTS									
ACTIVE CONSTRUCTION PROJECTS										
SS-6210A 49966	Zion Church Road and Zion Church Road All-way Stop	December 2023	November 2023	Page 64	121 K	NCDOT	/ach (fardner	Printed on 3/24/24 All-Way Stop was installed on 12/14/2023.		

	TIP/WBS No#	DESCRIPTION	LET DATE	COMPLETION DATE	STATUS	CONSTRUCTION COST	CONTRACTOR	PROJECT ADMINISTRATOR	COMMENTS
	1 55-6010AX	Zion Church Road and Central Heights Drive All- way Stop	October 2023	November 2023		20 K	NCDOT	NCDOT Zach Gardner 704-983-4400	All-Way Stop has been installed.
	HE-0015	NC 49 @ Prince Circle (West of General Services Drive SW) Convert existing full access crosssover to reduced conflict intersection with leftovers and signalized U-turn leftovers.	December 2023	Summer 2024		2 M	Nassiri Development	NCDOT Marc Morgan	Project Under CONstruction. Will finish median work in February and begin second access CONstruction in March. Completion still scheduled for mid Summer.
V	DJ00512	VARIOUS LOCATIONS - 3 sections of secondary roads for Resurfacing/FDR	SPRING 2024	December 2025		2.6 M		NCDOT Marc Morgan 704-983-4380	
A		VARIOUS LOCATIONS - 9 sections of secondary roads for AST	March 2024	October 2025		581 K		NCDOT Marc Morgan 704-983-4380	
R	4.20131 -	VARIOUS LOCATIONS - 38 sections of secondary roads for Resurfacing	March 2024	October 2025		3.1 M		NCDOT Marc Morgan 704-983-4380	
1	3.10131 - Contract	VARIOUS LOCATIONS - 1 Section of NC 3, 1 Section of NC 24/27 and 3 sections of secondary roads	December 2023	October 2025	0% Complete	2.6 M	NJR Group, Inc.	NCDOT Marc Morgan 704-983-4380	
0		VARIOUS LOCATIONS - 9 sections of secondary roads	March 2023	November 2024	0% Complete	2.4 M	NJR Group, Inc.	Marc Mordan	Anticipate work to begin Summer 2024
S	Contract	VARIOUS LOCATIONS - Sections of 10 secondary roads	March 2023	June 2024	100% Complete	416 K	Carolina Road Solutions LLC	NCDOT Marc Morgan 704-983-4380	PROJECT COMPLETED.
	4.10131 -	VARIOUS LOCATIONS - 1 Section of NC 3 and 3 sections of secondary roads	January 2023	October 2024	0% Complete	2.3 M	NJR Group, Inc.	Marc Mordan	Anticipate work to begin Spring 2024
	9.10131 -	VARIOUS LOCATIONS - 1 Section of NC 3 and 39 sections of secondary roads	December 2021	March 2024	64% Complete Page 65	5.5 M	NJR Group, Inc.	704 083 4380	Project has experienced delays due to weather. Anticipated delivery Spring 2024.

TIP/WBS No#	DESCRIPTION	LET DATE	COMPLETION DATE	STATUS	CONSTRUCTION COST	CONTRACTOR	PROJECT ADMINISTRATOR	COMMENTS	
	VARIOUS LOCATIONS - Installation of curb ramps.	April 2023	August 2024	40% Complete	486 K	East Construction Co., LLC	NCDO1 Jon Hinson 980-523-0080	Project is under CONtructiontion. Estimated completion date is 08/28/2024.	
	PROJECTS UNDER DEVELOPMENT								

Page 66 Printed on 3/24/24



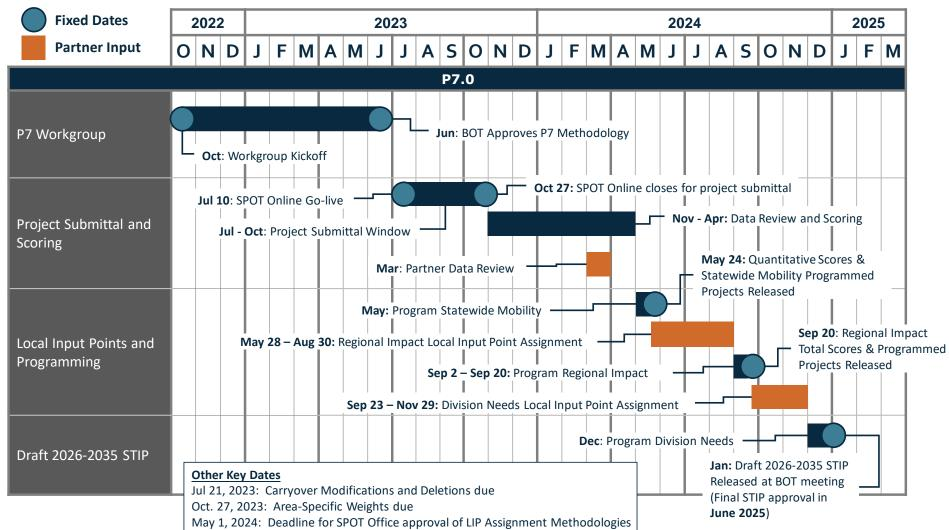
Ryan Brumfield, PE
Director, Strategic Initiatives
North Carolina Department of Transportation
rmbrumfield@ncdot.gov

Page 67 Printed on 3/24/24

P7 Schedule

Revised - March 2024

Dates set per P7 Workgroup in October 2022



Page 68 Printed on 3/24/24

RESOLUTION OF SUPPORT

WHEREAS, the North Carolina Department of Transportation (NCDOT) has issued a call for applications for the Bicycle and Pedestrian Planning Grant Initiative; and

WHEREAS, the City of Salisbury in Rowan County seeks to apply for a grant to fund a Bicycle and Pedestrian Plan; and

WHEREAS, the City of Salisbury requests the support of the Cabarrus-Rowan Metropolitan Planning Organization (CRMPO) in applying for the grant; and

WHEREAS, the Cabarrus-Rowan Metropolitan Planning Organization (CRMPO) has consistently supported bicycle and pedestrian planning initiatives by its member jurisdictions, and

WHEREAS, on March 27, 2024 the Cabarrus-Rowan Metropolitan Planning Organization (CRMPO) Transportation Advisory Committee (TAC) has voted to recommend endorsement of the City of Salisbury's efforts to apply for the grant; and

NOW, THEREFORE, BE IT RESOLVED that the Transportation Advisory Committee (TAC) of the Cabarrus-Rowan Metropolitan Planning Organization (CRMPO) supports the City of Salisbury as it applies for the North Carolina Department of Transportation Bicycle and Pedestrian Planning Grant.

		_		
Chair, Cabarrus-Rowan	Transportation	Advisory	Committee	

Adopted this the 27th day of March, 2024.

Page 69 Printed on 3/24/24



RESOLUTION OF SUPPORT NCDOT BICYCLE AND PEDESTRIAN PLANNING GRANT

WHEREAS, the North Carolina Department of Transportation (NCDOT) has issued a call for applications for the Bicycle and Pedestrian Planning Grant Initiative; and

WHEREAS, the City of Salisbury in Rowan County seeks to apply for a grant to fund an updated Bicycle Plan; and

WHEREAS, the current Comprehensive Bicycle Plan was adopted in 2009, and an updated plan will re-evaluate priorities and strategies culminating from significant new development, and provide guidance for project implementation; and

WHEREAS, the City of Salisbury City Council supports the application for the grant, understanding there will be a 30% match;

NOW, THEREFORE, BE IT RESOLVED that the City Council of the City of Salisbury supports the application for the North Carolina Department of Transportation's Bicycle and Pedestrian Planning Grant.

Adopted this the 19th day of March 2024.

Karen K. Alexander, Mayor

ATTEST:

Connie B. Snyder, City Clerk

Town of Landis Multimodal Demonstration Project

KIMBALL ROAD

Patterson Street to Main Street

Improvement Type

Sidewalks, Bike Lanes, and 4 Crossing Improvements (including a signal, a Rectangular Rapid Flashing Beacon (RRFB), traffic calming, and warning signage)

Cost Estimate*

- ~\$7,175,000 (in 2023 dollars)
- ~\$875,000 for design; ~\$250,000 for ROW; ~\$550,000 for utilities, ~\$5.500.000 for construction

*The planning-level cost estimate was developed using the P7 NCDOT Bicycle-Pedestrian Cost Estimation Tool. This tool assesses a wide variety of factors and characteristics of a project to generate a cost estimate that includes design, right-of-way acquisition, utilities work, and construction. During the preliminary engineering phase of a project, a more accurate cost estimate should be created.

Current Condition

This two-lane section of Kimball Road stretches from Patterson Street to Main Street and provides access across Grants Creek to South Rowan High School, the J. Fred

Corriher YMCA, South Rowan Regional Library, the Lake Corriher Wilderness Area, and Food Lion. Kimball Road otherwise mostly serves rural and residential areas and sees about 3,000 vehicles a day. Speed limits differ along the segment, with 35 miles per hour (mph) limits south of Grants Creek and 45 mph limits north of it.

There are currently no multimodal accommodations or paved shoulders along this segment, no designated safe ways to cross Kimball Road to get between the YMCA or library and the wilderness area, and no safe walking or biking routes to or from South Rowan High School from surrounding communities.

Recommendations

The addition of sidewalks and bike lanes along Kimball Road, with marked ADA-accessible pedestrian crossings at Main Street, at the YMCA, across Sutton Road, and at Patterson Street, would provide a safe connection for people walking or biking to the high school, YMCA, regional library, and/or wilderness area from surrounding areas and other parts of town.

The crossings at Main Street should include pedestrian signal heads and connect to the existing sidewalk across Main Street on the south side of Coach Deal Road to allow connections across the railroad.

Based on low expected traffic and laneage, the crossing at the YMCA should include a Rectangular Rapid Flashing Beacon (RRFB) and warning signs prior to the crossing in both directions. As RRFBs are most effective on roads with speeds of 35 mph or less, the speed limit should be lowered along all of Kimball Road to 35 mph, matching the existing speed limit south of Grants Creek. Additional traffic calming measures should be considered.

To accommodate crossings near South Rowan High School, the intersection between Patterson Street and Kimball Road should be turned into a three way stop, with crosswalks behind stop lines across Kimball Road and across Patterson Street and with pedestrian crossing warning signs approaching the intersection in all directions. The turn radius for right turns from Patterson Street to Kimball Road should be reduced to encourage slow turns and pedestrian awareness.

Page 71

Printed on 3/24/24



Photosimulation

Existing Condition





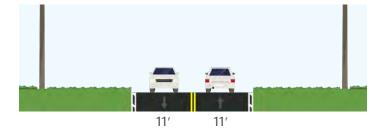
Photosimulations of Preferred Future Design



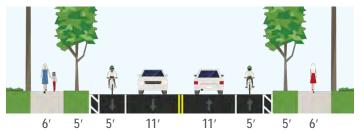


Illustrative Cross-Sections

Illustrative Current Cross-Section



Illustrative Preferred Cross-Section



Additional Constraints and Challenges

In order to fit both pedestrian and bike accommodations the into the 60' right of way while matching NCDOT typical cross-section standards, Kimball Road will need to be upgraded to curb and gutter.

Kimball Road is lined with utility poles along most of the segment. While there is enough space between the road and the utility poles that relocation is likely unnecessary, the Town would need to work closely with the utility provider in design.

Much of the southern side of Kimball Road is fairly hilly and may pose topography challenges. In addition, there are areas where space for adding sidewalks and bike lanes is limited due to ponds, ditches, vegetation, or property fences. Sidewalks may need to be closer to the street than typical cross-sections in some places. Kimball Road is also lined with several driveways on both sides of the road that would need to be retained and safely incorporated in sidewalk designs.

The recently rebuilt existing bridge over Grants Creek appears to have been designed with paved shoulders and with space for multimodal accommodations in mind, so it should be possible to incorporate bike lanes and sidewalks in the space provided; however, this would need to be confirmed during design. If the bridge is unable to accommodate them, there would be additional costs involved in bridging Grants Creek.

To fully provide a safe route to school, the Town would need to work with South Rowan High School to ensure the sidewalk continues onto school property and connects to the school as needed.

Page 72

Printed on 3/24/24

Town of Faith Multimodal Demonstration Project

MAIN STREET

Brown Street to Church Street



Improvement Type

Lane Restriping, Utility Relocation, Sidewalk and Crossing Improvements (including Curb Bumpouts)

Cost Estimate*

- **~\$2,250,000** in 2023 dollars
- ~\$240,000 for Design
- ~\$35.000 for ROW
- ~\$725.000 for Utilities
- ~\$1,250,000 for Construction

*The planning-level cost estimate was developed using the P7 NCDOT Bicycle-Pedestrian Cost Estimation Tool. This tool assesses a wide variety of factors and characteristics of a project to generate a cost estimate that includes design, right-of-way acquisition, utilities work, and construction. During the preliminary engineering phase of a project, a more accurate cost estimate should be created.

Current Condition

This two-lane section of Main Street between Brown Street and Church Street cuts through the center of Downtown Faith. The segment is lined with homes, churches, and several small local shop buildings and serves both through traffic to Salisbury and local traffic in Faith. Faith Academy is near the northern end of the segment, located on School Street.

Lanes are currently much wider than what is recommended or necessary. Where on-street parking exists, lanes are over 13 feet wide and in other areas lanes are up to 17 feet wide. This can lead to drivers speeding through the downtown.

While sidewalks do exist among most of the segment, they are mostly narrow, directly next to and often flush with the road, and frequently obstructed by utility poles. Crossings are often unmarked or poorly marked.

Recommendations

Restriping Main Street with narrower 11-foot lanes would provide additional space for improved sidewalks without loss of parking spaces and helping calm speeds through downtown.

Moving the sidewalk further from the road and converting the space with utility poles in between to a planting strip would help provide clearer, wider sidewalks and a safer and more enjoyable walking experience.

All crossings should be striped and updated to ADA standards. Replacing do-not-park striping with curb bumpouts would help provide additional space for people walking, safer crossings, and a more pleasant streetscape.

Page 73

Printed on 3/24/24

Photosimulations

Existing Conditions





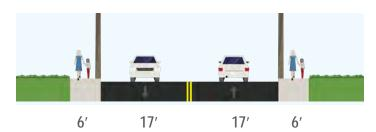
Photosimulations of Preferred Future Design



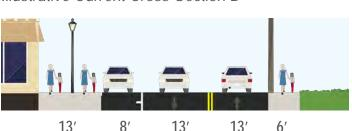


Illustrative Cross-Sections

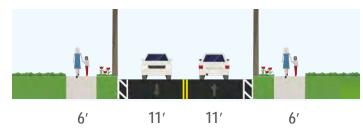
Illustrative Current Cross-Section A



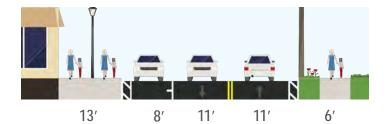
Illustrative Current Cross-Section B



Illustrative Preferred Cross-Section A



Illustrative Preferred Cross-Section B



Additional Constraints and Challenges

Some properties along the segment limit space available for widening or moving the sidewalk. Several yards are elevated and bounded with stone walls, while several properties on the east side of Main Street have parking lots facing the street. The existence of the stone retaining walls may also result in costs higher than the cost estimate.

Brown Street, Gantt Street, and the segment of Main Street that connects them are part of NC Bike Route 2, meaning people cycling will need a safe way to proceed along the route for regional bikeway connectivity. The intersections at Brown Street and Gantt Street need to be designed to accommodate safe bicycle travel across Main Street.

While the sidewalk on the east side of Main Street reaches School Street, there is no sidewalk currently connecting Main Street to Faith Academy. Providing a sidewalk along School Street would provide a safer walking roll to the sidewalk along School Street, there is no sidewalk currently connecting Main Street to Faith Academy. Providing a sidewalk along School Street, there is no sidewalk currently connecting Main Street to Faith Academy.

	RIDER TRANSIT					RIDER ADA PARATRANSIT						
	2019	2020	2021	2022	2023	2024	2019	2020	2021	2022	2023	2024
January	35154	32795	19946	13670	26317	26781	1014	1233	1064	1291	1877	1755
February	32851	31073	23498	20251	25535	28616	1001	1238	1065	1358	1459	1717
March	35038	25626	36652	23914	28482		1066	887	1558	1626	1781	
April	33822	15732	36209	24336	26145		1117	550	1555	1474	1565	
May	36735	18489	36769	24130	28,564		1015	687	1464	1542	1609	
June	36931	22239	35573	26036	27521		918	997	1370	1638	1629	
July	37265	22975	27155	24640	27290		956	1065	1305	1476	1536	
August	38455	22020	27824	26857	31323		1041	1191	1233	1740	1978	
September	35590	21712	27014	27278	27870		1076	1231	1286	1553	1511	
October	37727	24501	28779	27419	29829		1175	1024	1304	1550	1728	
November	32930	22073	25692	25003	27854		1132	959	1424	1731	1594	
December	32848	19994	24882	24418	26707	_	1049	1044	1463	1651	1465	
Totals	425346	279229	349993	287,952	333,437	55,397	12560	12106	16091	18630	19732	3472

	SALISBURY TRANSIT SYSTEM					SALISBURY ADA PARATRANSIT						
	2019	2020	2021	2022	2023	2024	2019	2020	2021	2022	2023	2024
January	11588	10836	4631				669	662	605			
February	10819	10426	4495				664	587	553			
March	10813	8444	5069				621	641	711			
April	11383	4344	5058				629	442	737			
May	15528	4230	4698				754	505	673			
June	10983	5406	5225				698	618	762			
July	12228	5987	6240				855	605	680			
August	13186	5505	6527				854	495	682			
September	11472	5350	6081				827	529	659			
October	12645	5758	6087				801	590	639			
November	12742	4384	5667				644	545	613			
December		5416	7190					718	703			
	133387	76086	66968				8016	6937	8017			

NCDOT TPD NEWS



NCDOT TPD Cabarrus-Rowan Metropolitan Planning Organization Newsletter

March 2024

Advance Mobility NC

Advance Mobility NC is the NCDOT next chapter in the field of autonomous transportation. It aims to leverage the work of NCDOT's aviation, integrated mobility and rail divisions to create a multimodal transportation system that improves the mobility of people and freight. NCDOT plans to invest in new multimodal technologies to improve services, including autonomous vehicles and advanced air mobility, connected streets and freight transfer hubs.

- For more information on Advance Mobility NC, visit: https://www.ncdot.gov/divisions/aviation/advance-mobility/Pages/default.aspx
- For more information on the CASSI (Connected Autonomous Shuttle Supporting Innovation) Program, visit: https://www.ncdot.gov/divisions/integrated-mobility/innovation/cassi/Pages/default.aspx

USDOT Releases National Roadway Safety Strategy Progress Report

The USDOT National Roadway Safety Strategy (NRSS) outlines the Department's comprehensive approach to significantly reduce serious injuries and deaths while working toward zero roadway fatalities. The NRSS adopts a Safe System approach focused on five key objectives: safer people, safer roads, safer vehicles, safer speeds, and post-crash care. A 2024 progress report provides an update on USDOT efforts since the NRSS launch two years ago and outlines new commitments to actions to improve safety. The report also highlights USDOT partners that represent advocacy groups, private-sector organizations, and all levels of government that have pledged to advance roadway safety. (https://www.transportation.gov/nrss/2024-progress-report-national-roadway-safety-strategy)

Intelligent Transportation System Technologies for Pedestrian Safety

To address pedestrian safety and gain deeper insights into this issue, the Intelligent Transportation Systems Joint Program Office offers a webpage to explore data visualizations on pedestrian fatalities and discusses how Intelligent Transportation System (ITS) technologies can help reduce them. The webpage includes data on pedestrian fatality trends and interactive maps of deaths across the US, as well as information on the deployment of ITS technologies among freeway, arterial, and transit agencies. Additionally, it provides examples of ITS pedestrian safety benefits, cost data for ITS implementation, and lessons learned.

For more information, visit: https://www.itskrs.its.dot.gov/decision-support/
pedsafety-datastory

"Connecting people, products and places safely and efficiently with customer focus, accountability and environmental sensitivity to enhance the economy and vitality of North Carolina..."

- NCDOT Mission Statement

IMD Multimodal Planning Program

The deadline for grant applications for the IMD Multimodal Planning Program is on **March 25**, **2024**.

See the link below for more details:

https://connect.ncdot.gov/ municipalities/PlanningGrants/IMD-Multimodal-Planning-Program/ Pages/default.aspx

IMD TDM Program Grant

The deadline for grant applications for the IMD TDM Program Grant is on **March 29**, **2024**.

See the link below for more details:

https://connect.ncdot.gov/business/
Transit/Pages/TDM.aspx



USDOT Safe Streets and Roads for All Grant

USDOT initiated the latest round of Safe Streets and Roads for All (SS4A) grants to provide Federal funding to communities to prevent roadway deaths and serious injuries. The SS4A program provides funding for two types of grants: Planning and Demonstration grants and Implementation grants. New in FY24, Implementation grant applicants must have an eligible action plan, which they may submit to USDOT for pre-application review to confirm eligibility. The SS4A funding opportunity has multiple application deadlines. Implementation grant applications are due by **May 16, 2024**, while Planning and Demonstration grant applications have three deadlines through the year, the earliest of which is **April 4, 2024**. The SS4A program website serves as a resource hub and offers examples of previously funded activities and information about eligibility, application process, and more.

Contact Us

Emily Stupka

NCDOT TPD

1 S. Wilmington Street Raleigh, NC 27601

(919) 707-0985

elstupka@ncdot.gov

Visit us on the web at www.ncdot.gov

https://www.transportation.gov/grants/SS4A

Upcoming	Date
Last day to submit adopted FY 25 UPWP with resolution, 5 year planning calendar and	March 28, 2024
MPO self-certification of long range planning.	
Last day to submit revisions to TPD for FY 24 UPWP with signatures	April 19, 2024
3rd Quarter 5303 Claim (January 1, 2024 to March 31, 2024) due	April 26, 2024

NCDOT Statewide Plans:

To learn more, click on the following links:

- NC Moves 2050 Plan (or go to ncdot.gov/ncmoves)
- <u>NCDOT Strategic Transportation Corridors</u> (or go to ncdot.gov and search: Strategic Transportation Corridors)
- NCDOT Comprehensive State Rail Plan (25-Year Vision) (or go to ncdot.gov and search: rail plan)
- NC Statewide Multimodal Freight Plan (2015-2040) (or go to ncdot.gov and search: public transportation plan) An update is currently underway
- Great Trails State Plan (or go to ncdot.gov and search: Great Trails)
- <u>Connecting North Carolinians to Opportunities (Public Transportation strategic Plan—2018)</u> (or go to ncdot.gov and search: public transportation plan)
- NCDOT Resilience Strategy Report (2021) (or go to ncdot.gov and search: resilience strategy report)
- Statewide Pedestrian & Bicycle Plan (2013) (or go to ncdot.gov/biceped/walkbikenc)

Other Plans:

- N.C. Climate Risk Assessment and Resilience Plan by Department of Environmental Quality (or search: 2020-Climate-Risk-Assessment-and-Resilience-Plan.pdf)
- NC FIRST Commission (or go to ncdot.gov and search: First Commission)

Helpful Links:

Click on links below to learn more:

- NCDOT home page—ncdot.gov
- Real-Time Traffic—DriveNC.gov | North Carolina Traffic & Travel Information
- Report a pothole—<u>NCDOT Contact Us Form</u>
- NCDOT: State Transportation Improvement Program ncdot.gov/sti
- Interactive Bicycle Routes Map—https://www.ncdot.gov/bikeped/ncbikeways/default.aspx
- Links to all traffic count data information Traffic Survey Group (ncdot.gov)
- NCDOT Interactive Traffic Volume Map—Traffic Volume Maps (ncdot.gov)
- Traffic Safety Data & Engineering—NCDOT: Traffic Safety Data & Engineering



N.C. Department of Transportation **Biannual Cleanup Drive**

APRIL 13-27, 2024



ncdot.gov/littersweep

Forms, posters, and telephone listings are available on our website.









ADOPT-A-HIGHWAY

Learn how you can help keep North Carolina beautiful. apps.ncdot.gov/LM



SWAT-A-LITTERBUG

Littering is illegal and a fineable offense upon conviction. G.S. 14-399. Let us know when a person is littering by contacting Litter Management through the Online Swat-A-Litterbug process or by calling the NC State Highway Patrol at *HP or NCDOT Litter Management at 1-800-331-5864. Find out more at *ncdot.gov/litterbug*.





Spot Safety & Mobility Projects

NCDOT Division of Highways

Division 10

March 20, 2024



Connecting people, products and places safely and efficiently with customer focus, accountability and environmental sensitivity to enhance the economy and vitality of North Carolina

- Spot safety funds are used to develop smaller improvement projects to make safety improvements and spot mobility funds are used to address congestion.
- The maximum allowable contribution of safety funds per project is \$400,000. Maximum allowable for mobility funds is \$750,000.
- Projects are evaluated using cost -benefit ratio based on frequency of correctable crashes, severity of crashes, delay, and congestion.

Page 80

 Typical projects include roundabouts, turn lanes, traffic signal, and reduced conflict intersection.

Printed on 3/24/24

- Federal discretionary funding allocated by CRMPO requires a 20% local match.
- Safety and mobility funds can be used for all or part of the local match.
- Due to construction cost escalation, safety and mobility funds are not always able to fund the entire match.
- For competitive projects, the safety and mobility funds can reduce the local contribution amount to a municipality.
- For projects which are competitive for safety or mobility funds, NCDOT can assist with developing conceptual cost estimate.

 A \$6 million dollar intersection project qualifies for both spot safety and mobility funds. CRMPO allocates discretionary funds, but a 20% match of \$1.2 million dollars is required.

Fund Source	Amount	Percent		
Spot Safety Funds	\$400,000			
Spot Mobility Funds	\$750,000	20%		
Local Funds	\$50,000			
DA Funds	\$4,800,000	80%		
Total	\$6,000,000	100%		

Page 82 Printed on 3/24/24

Contact Us

Theo Ghitea, PE tghitea@ncdot.gov 980-262-6292

Sean Epperson, PE sm epperson@ncdot.gov 704-983-4415





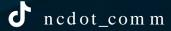




NCDOTcom munications







Federal Funded Projects with Spot Mobility or Spot Safety Matches

TIP	Description	Funding Sources		Amount	Total Funds
U-6246	NC 84 and Rocky River Rd, Construct	Federal BGDA	\$	1,805,000.00	
	Improvements	Spot Mobility	\$	725,000.00	
		Local	\$	100,000.00	
					\$ 2,630,000.00
U-6247	NC 84 and Potter Rd, Costruct Improvements	Federal	\$	2,230,000.00	
		Spot Mobility	\$	750,000.00	
		Local	\$	386,500.00	
					\$ 3,366,500.00
HL-0055	Potter Rd. and Forest Lawn Dr, Construct	Federal	\$	2,344,000.00	
	Roundabout	Spot Mobility	\$	400,000.00	
		Local	\$	272,000.00	\$ 3,016,000.00
HL-0117	NC 218 at Love Mill Rd, Construct Roundabout	Federal	\$	2,000,000.00	
		Spot Safety	\$	536,000.00	
		Hi/Lo	\$	321,000.00	\$ 2,857,000.00
U-6087	Potter Rd and Wesley Chapel Rd, Construct	Federal	\$	2,159,160.00	
	Roundabout	Spot Mobility	\$	475,250.00	
		Local	\$	275,000.00	
					\$ 2,909,410.00
U-6088	New Town and Marvin Rd, Construct Roundabout	Federal	\$	2,034,000.00	
	New Town and Ivial vill Na, Construct Noundabout	Spot Safety	\$	321,000.00	
		Local	\$	216,000.00	
		Contingency	\$	105,000.00	
		Small Construction	\$	66,609.77	
					\$ 2,742,609.77
U-6090	Weddington Matthews Rd and Tilley Morris Rd,	Federal	\$	2,439,732.00	
	Construct Roundabout	Spot Safety	\$	517,500.00	
		Local	\$	208,058.00	
					\$ 3,165,290.00
W-5710Z	NC 200, NC 521 and Rocky River Rd, Construct	HSIP	\$	1,127,108.37	
	Roundabout	Federal	\$	1,651,927.00	
		Spot Safety	\$	515,482.05	
		Local	\$	200,000.00	
					\$ 3,494,517.42
U-6091	Mattthews Weddington Rd and Chestnut Rd,	Federal	\$	1,645,613.00	
	Construct Roundabout	Spot Safety	\$	171,577.16	
		Local	\$	770,815.89	
		State Match	\$	181.40	
			<u> </u>		\$ 2,588,187.45
W-5710Y	New Town and Waxhaw Indian Trail, Construct	HSIP	\$	1,041,562.76	
	Roundabout	Federal	\$	1,385,000.00	
		Spot Safety	\$	346,250.00	
					\$ 2,772,812.76
HL-0113	Lancaster Hwy and Providence Rd West, Construct	BGDA	\$	1,185,000.00	
	Improvements	LOCAL	\$	2,500,000.00	
		Spot Mobility	\$	750,000.00	4
					\$ 4,435,000.00
C-5613D	NC 51 and Sam Newell, Construct Improvements	CMAQ	\$	612,000.00	
		Spot Safety	\$	299,296.93	A 0/:
					\$ 911,296.93

Page 84 Printed on 3/24/24